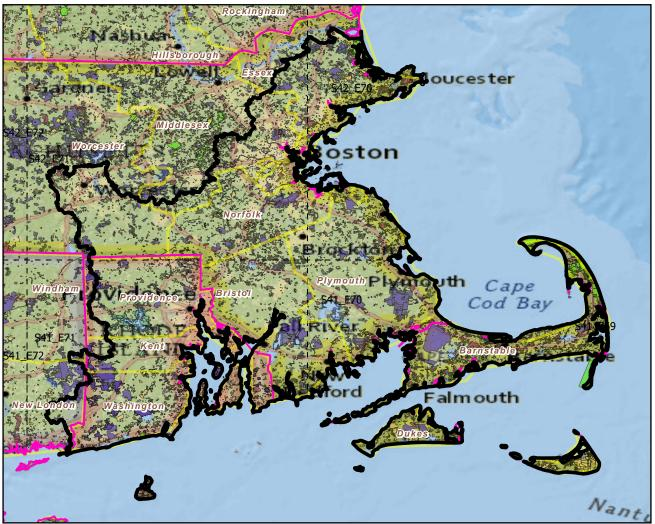
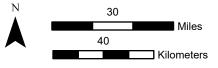
010900 Massachusetts-Rhode Island Coastal

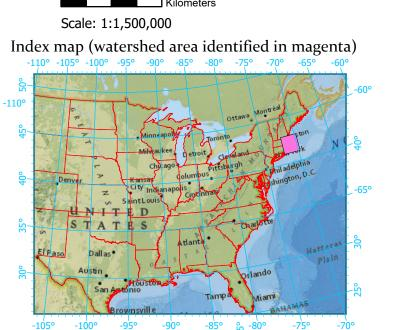
Watersheds (HUC6) with Protected Areas and Forest Inventory Plots

Landscape Change Research Group Iverson, Prasad, Peters, Matthews Northern Institute of Applied Climate Science USFS Northern Research Station Delaware, Ohio





Center: 70°55'50"W 41°59'12"N States: Connecticut; Massachusetts; Rhode Island





Note: This map page is intended to accompany the forest summary tables, based on the inventory plots shown (approximately). Tables are located at https://www.fs.fed.us/nrs/atlas/combined/resources/summaries/HUC6/. Based on the National Watershed Boundary Dataset, USGS.gov.