
BIOMASS AND BIOENERGY XXX (2012) I-I5



Available online at www.sciencedirect.com

### SciVerse ScienceDirect



http://www.elsevier.com/locate/biombioe

# Buffers for biomass production in temperate European agriculture: A review and synthesis on function, ecosystem services and implementation

### Benjamin Christen\*, Tommy Dalgaard

Aarhus University, Institute for Agroecology, Blichers Allé 20, DK-8830 Tjele, Denmark

#### ARTICLE INFO

Article history: Received 13 December 2011 Received in revised form 14 May 2012 Accepted 18 September 2012 Available online xxx

Keywords: Riparian buffer Short rotation coppice Short rotation forestry Farm diversification Agri-environmental management Diffuse pollution

#### ABSTRACT

Buffer strips on agricultural land have been shown to protect surface water quality by reducing erosion and diffuse pollution. They can also play a key role in nature conservation and flood risk mitigation as well as in the design of bioenergy landscapes resilient to changes in climate, environmental pressures from intensive agriculture and policy developments. Use of conservation buffers by farmers outside of designated schemes is limited to date, but the increasing demand for bioenergy and the combination of agricultural production with conservation calls for a much wider implementation.

This paper reviews the biophysical knowledge on buffer functioning and associated ecosystem services. It describes how a three-zone buffer design, with arable fields buffered in combination by grassland, short rotation forestry (SRF) or coppice (SRC) and undisturbed vegetation along water courses, can be incorporated into farming landscapes as productive conservation elements and reflects on the potential for successful implementation.

Land use plays a much greater role in determining catchment hydrology than soil type: shelterbelts or buffer strips have markedly higher infiltration capacity than arable or pasture land. Root architecture of trees, shrubs and herbaceous plants differs between species and is important for the extent of hydrological changes after establishment. Riparian buffers retain 30–99% of nitrate N and 20–100% of phosphorus from runoff and shallow groundwater. Buffers are also highly effective for pesticide removal and farmland biodiversity conservation with a high potential for low-input fuel, feed, or fibre production. Landscape amenities, sporting opportunities, and a display of land stewardship are additional benefits.

© 2012 Elsevier Ltd. All rights reserved.

#### 1. Introduction

#### 1.1. Background

In the 1980s, research into riparian buffers and other landscape elements planned to reduce nonpoint-source pollution, and potentially produce biomass for bioenergy, really began to develop [1,2]. In the following 30 years, with the raised nature protection concerns and energy prices, an impressive amount of studies have been published on the subject, enough to recently warrant a comprehensive review or meta-analysis every few years on the details of buffer functions for specific contaminants like N [3], P [4,5], sediment [6], a mix of these [7,8] or the potentials for bioenergy production from biomass [9,10].

Despite deep insights into nutrient cycling and contaminant pathways, the answer to one question remains elusive:

\* Corresponding author. Tel.: +45 8715 4761.

E-mail address: benjamin.christen@agrsci.dk (B. Christen). 0961-9534/\$ – see front matter © 2012 Elsevier Ltd. All rights reserved. http://dx.doi.org/10.1016/j.biombioe.2012.09.053

Please cite this article in press as: Christen B, Dalgaard T, Buffers for biomass production in temperate European agriculture: A review and synthesis on function, ecosystem services and implementation, Biomass and Bioenergy (2012), http://dx.doi.org/10.1016/j.biombioe.2012.09.053

'How widely applicable are the effects we observed?' [1] p. 1474. What can be said with certainty is that, apart from the added benefit of low-input biomass production opportunities, managed buffers do have a positive effect for water quality conservation although the exact quantification on larger scales has been unattainable so far.

#### 1.2. Why install buffers for biomass production?

The reasons for installing buffers for environmental protection and thereby creating bioenergy production landscapes in the meantime remain as important as ever: the eutrophication of streams, lakes and estuaries that threatens ecosystems and fisheries in coastal waters through algal blooms and oxygen depletion events (hypoxia) has been brought down by action plans and monitoring programs such as found in Denmark [11,12], but the problem of hypoxia in shallow waters receiving nutrient inputs from intensive agriculture like in most of the Baltic Sea has proved to be persistent [13]. As the EU Water Framework Directive [14] demands good ecological status of water bodies by 2027 at the latest, further reductions in nutrient losses are needed; a goal which in many areas will be hard to achieve with existing best management options. With rising energy prices, the future shortage of fossil energy sources and the threatening climate changes, new measures that combine environmental protection with renewable energy production and carbon sequestration for the mitigation of greenhouse gas emissions are required [15]. One way to meet these challenges may be a rethinking of farming systems into combined food and bioenergy production landscapes.

#### 1.3. Aim

This paper aims to (i) review the biophysical knowledge on buffer functioning relevant for designing efficient and environmentally friendly biomass production buffers in conjunction with reflections on landscape impacts and on-farm decision making, and (ii) present buffer designs to be implemented in a real bioenergy landscape scenario and the potential benefits thereof to farmers.

#### 2. Methodology

An extensive, desk-based literature review was conducted to establish the current knowledge on

- 1 Hydrological effects of tree planting and buffer establishment
- 2 Buffer functioning for mitigation of surface water pollution by nitrogen, phosphorus and pesticide leaching, focussing on how the biophysical processes influence practical design considerations such as buffer structure, slope, width and placement
- 3 Biodiversity effects of introducing linear, semi-natural landscape features like shelterbelts and buffers and partially substituting high-input annual crops with lowintensity perennials
- 4 Biomass yields of multipurpose grasses and suitable SRC and SRF tree species

5 Socio-ecological factors related to buffer establishment like landscape perceptions and farmer decision making regarding landscape management.

Based on these findings and considering the available space and probable production aims for biomass and timber in two Danish research landscapes at Bjerringbro/Hvorslev subcatchment of the river Gudenå, central Jutland (9°40'13.2018" E, 56°20'27.7039" N) and Norsminde Fjord catchment, eastern Jutland (10°14'02.8130" E, 56°00'39.5032" N) along with the properties of typical farm equipment and forest service provider machinery, 7 distinct buffer layouts were designed. These viable designs were then analysed for their potential benefits to farmers in the areas of environmental regulations, farm economics, time management and personal interests and preferences. To verify the findings, design viability and compatibility with farmers' interests, a 0.2 ha trial site was established.

## 3. Findings: biophysical knowledge and environmental effects

#### 3.1. Hydrology

For surface runoff, land use is the defining parameter for the hydrology of any area. According to Bachmair et al. [16], it determines soil structure and infiltration capacity to a much higher degree than soil type and is the reason for fundamental hydrological differences between e.g. fields and forests. Landscape structures like shelterbelts or buffer strips therefore change the local hydrology. If placed at the bottom of a slope, a shelterbelt preferentially takes up water from lateral flow, leading to a drying effect for the slope above the shelterbelt and an increase in its ability to absorb moisture during autumn rewetting [17]. Runoff is reduced and infiltration on the slope is enhanced, reducing the amount of nutrient loss. As long as the soil is not saturated, surface runoff reaching a shelterbelt/upland buffer is caught in a sink-for-runoff effect as former fields and areas used for grazing planted with trees have an up to 20 or 60 times higher infiltration capacity respectively [18,19]. Living tree roots provide fast pathways for water into deeper soil layers [20,21] and enhance water holding capacity by adding substantial amounts of organic matter as well as increasing soil porosity [22]. The changes happen within a timeframe of only a few years [19,23]. Marshall et al. [24] conclude, from a study in mid-Wales, that landscape structures such as fenced off shelterbelts in the uplands therefore have the potential to reduce the flashy response character of catchments to heavy rainfall events and mitigate flood peaks and flood-related damages.

The hydrological effect of trees is species dependent as the root architecture and penetration capability varies substantially (Fig. 1), affecting water uptake rate and distribution of infiltrating water.

The influence of tree evaporation on groundwater is dependent on season, height of the water table and slope of the aquifer. Ryszkowski and Kędziora [25] showed, on a sandy soil in Poland, that water uptake from the groundwater table (as opposed to other available water in the soil matrix) by

### ARTICLE IN PRESS




Fig. 1 – The three major root system classes: (A) diffuse heart shaped, (B) taproot, (C) sinker [37] compared to photographs of a type A root from Downey Birch (B. *pubescens*, left) and a type C root from Common Ash (F. *excelsior*, right). Root architecture under fenced off shelterbelt on stony clay soil revealed by application of dye solution (Brilliant Blue FCF 4 g  $l^{-1}$ ) equivalent to 80 mm precipitation over duration of 8 h. One box is 10 × 10 cm (after [20]).

shelterbelts varied between 18 and 37% of overall tree water use at the beginning of the growing season to 30–50% in summer. In their study of 10 m wide shelterbelts, an aquifer slope of 4% or 1% translated to an uptake of groundwater influx of 18% or 68% respectively. According to Burt et al. [26], in general the groundwater table is lower under a shelterbelt than under the adjoining fields, creating an influx of groundwater towards the shelterbelt. In prolonged dry periods this can in the case of riparian buffers lead to a reversal of the hydraulic gradient between stream and buffer with surface water infiltrating into the buffer zone.

#### 3.2. Nitrogen

The effectiveness of riparian buffers in retaining or removing nitrate—N (NO<sub>3</sub>) through plant uptake or denitrification has been shown to be in the range of 30–99% regardless of buffer composition, although buffers combining grass and trees tend to be more effective than buffer strips consisting only of herbaceous vegetation [3,25,27–32]. It has been shown that some riparian grass—buffers turn into a net source of NO<sub>3</sub> after a few years if there is no removal of biomass [33]. Evidence points into the direction of tree or grass—tree buffers displaying the same behaviour [34].

Denitrification is efficient under suboxic conditions and with readily available organic carbon; it can remove  $30 \text{ kg ha}^{-1}$ -170 kg ha $^{-1}$  of NO<sub>3</sub> [35,36]. Burt et al. [26] describe the process as of special importance during winter when the water table in riparian buffers tends to be high enough to induce suboxic conditions in the upper soil layers of flat stream banks which are rich in organic matter. Buffers on steep slopes will therefore usually not be very effective at denitrification. Trees enrich the lower soil layers with organic carbon due to their deep root network and various root exudates [37]. Autumn leaf fall is also likely to play a role in reducing NO<sub>3</sub><sup>-</sup> leaching as it adds considerably more C than N to the upper soil layers and increases the potential for other Nimmobilising processes [28]. This effect is enhanced by a high C/N ratio in the leaf litter [38] as found in tree species like birch (Betula spp.), poplars (Populus spp.) and many conifers.

Species-specific N-uptake values have not been studied much to date. Tufekcioglu et al. [38] measured long-term N-immobilisation (harvestable N) of 37 kg ha<sup>-1</sup> a<sup>-1</sup> in living and dead biomass of poplars (*Populus* spp.) in a buffer strip. Uri et al. [39] showed that the N-uptake of silver birch (Betula pendula L.) increases significantly with increasing soil  $NO_3^-$  levels and varies between 5.5 and 10.5 kg per metric ton of dry matter (DM) produced. 41–62% of the assimilated N is found in

the leaf biomass and is therefore not immobilised. With an average N-uptake of 175 kg ha<sup>-1</sup> a<sup>-1</sup> for young birch (*Betula* spp.) trees on former arable land [40] this means an annual N-immobilisation between 103 kg ha<sup>-1</sup> and 67 kg ha<sup>-1</sup>. Fortier et al. [41] also showed large variation of N-uptake dependent on available  $NO_3^-$  with poplar hybrids (*Populus* spp.) at different sites accumulating between 47 kg ha<sup>-1</sup> N and 490 kg ha<sup>-1</sup> N in woody biomass over 6 growing seasons. How species-specific C/N ratios in leafs or needles influence N-immobilisation in this context has apparently not been published.

Apparently, biodiversity effects on N-uptake in buffer strips have also hitherto not been published. Species choice for buffer establishment therefore can only be informed by growth potential and, if known, rooting behaviour to maximise utilization of the available rooting space.

Drainage negates most buffer effects as N removal by either plant uptake or denitrification is dependent on the residence time of water in the buffer strip [4,26,42–44].

A negative side-effect of denitrification is the production of nitrous oxide (N<sub>2</sub>O), a powerful greenhouse gas (GHG). As Davidson and Firestone [45] described with their 'Leaky Pipe' model, N may leave a buffer system in various ways, one of which is in the form of N<sub>2</sub>O emitted from the soil surface to the atmosphere. Hefting et al. [46] showed that permanently N-saturated buffers, woodland to a higher degree than grass, can be very conducive to this process. Also, plant species able to actively transport gases via aerenchyma like alders (Alnus spp.) or reed meadow grass (Glyceria grandis L.) provide direct pathways for N<sub>2</sub>O effluxes from lower soil layers, bypassing the upper soil layers which have been shown to regulate soil surface N<sub>2</sub>O fluxes and equalize the spatially highly variable  $N_2O$  production in the subsoil [47]. So far it has not been possible to calculate N2O emissions from buffer zones on a landscape level, mainly because of the process heterogeneity in riparian zones which has been conceptualized as 'hot spots and moments' of retention, degradation and production [48]. To our knowledge there are no studies published on the GHG balance of fossil fuel substitution by biomass for bioenergy production in buffers and the accompanying increase in N<sub>2</sub>O emissions. Likewise, there seems to be no comparative data on N<sub>2</sub>O emissions further down the system, especially in coastal bottom waters where high nutrient loading induces the narrow band of limited oxygen-availability where N2O production peaks, an effect widely observed in the Baltic Sea.

#### 3.3. Phosphorus

The effectiveness of buffer strips in retaining P varies between 20% and 100% [29,31,49–51] with the main P losses due to streambank erosion and sediment-bound particulate P in runoff, although losses through drainage and leaching of soluble P due to a high groundwater table also play important roles [52,53]. Decreasing sediment particle size decreases the amount of particulate P that can be retained in buffers. Diebel et al. [49] state that 25% of the clay fraction in a given sediment load cannot be buffered as the fine particles remain in suspension and reach watercourses with the part of field runoff that does not infiltrate. Since P preferentially binds to clay minerals they calculate that 20% of the sediment P load is unbufferable if 10% of the sediment is of the clay fraction. In

areas having predominantly clay-soils it is therefore important to minimize the loss of P as most of it will be unbufferable.

Very flat areas pose another difficulty for buffering P, as runoff follows microtopography resulting in slow flowing rivulets and ponds across fields, keeping fine particles in suspension and washing P from plant surfaces. For this case, Sheppard et al. [54] recommend asymmetric, strategically placed perennial vegetation.

A grass strip containing stiff stemmed grass that cannot be flattened by runoff is seen as an essential component of any buffer strip designed to capture sediment and thereby particulate P in most studies [4,6,32,54–56]. The grass strip reduces runoff velocity and spreads the runoff more evenly, facilitating better infiltration and sediment capture.

According to Cooper et al. [33], most P is retained in the upper 5–10 cm of the soil where particulate P is slowly transformed into soluble, biologically active P. Conditions favourable for denitrification and therefore  $NO_3^-$  removal also speed up this transformation process [4]: unmanaged riparian buffers without regular biomass removal soon start to leach soluble P [54,57,58], turning the problem of N in estuaries and coastal waters into a problem of P in rivers and lakes.

Herbaceous biomass removal should take place at least once a year before the first frost as P in decomposing plant material is rapidly transformed to soluble P by freezing/thawing cycles [59]. Published harvestable amounts of P for grasses in riparian buffers are between 10 kg ha<sup>-1</sup> and 15 kg ha<sup>-1</sup> for a single yearly cutting [5,57,60]. Sheaffer et al. [61] report a P-uptake of 72 kg ha<sup>-1</sup> for reed canary grass (*Phalaris arundinacea* L.) on a wastewater application site with extreme NO<sub>3</sub><sup>-1</sup> availability. Although multiple cuttings and extensive grazing are mentioned in some studies as a way to achieve nutrient removal, apparently no data on the actual net effect has so far been published.

P immobilisation values for woody biomass published range from 1.5 kg ha<sup>-1</sup> a<sup>-1</sup> to 15 kg ha<sup>-1</sup> a<sup>-1</sup> [5,39,41,57], the high variability between the studies resulting from differences between near-boreal and temperate climate zones as well as different tree species and site-specific N-availability. P-uptake does not seem to increase under conditions of high P availability [39].

#### 3.4. Pesticides

Pesticide trapping efficiency is difficult to generalize, as different pesticides have different properties regarding solubility, sorption characteristics and mobility under different hydrological conditions [62]. According to Otto et al. [63], grass strips of 4-6 m width are the most effective buffer type to retain many different pesticides with efficiency close to 100%. Lin et al. [64] measured grass strip efficiency of up to 80% for retaining and degrading 'Atrazine' (2-chloro-4-(ethylamino)-6-(isopropylamino)-s-triazine). C4 plants were more suitable for degrading this pesticide than C3 plants and degradation correlated with microbial activity. Other pesticides like 'Isoxaflutol' (5-cyclopropyl-4-(2-methanesulphonyl-4-trifluoromethylbenzoyl)isoxazole) are degraded abiotically and species composition has no influence on the process. Most pesticides sorb preferentially to dead organic material: cutting the grass strip without biomass removal increases

effectiveness. The same is true for leaf litter [50]. Not removing the biomass will lead to nutrient leaching, so it may be a matter of timing to achieve both pesticide retention and nutrient removal. Lowrance et al. [65] calculated pesticide trapping efficiency from runoff reaching the watercourse while still above ground to  $2-6\% \text{ m}^{-1}$  buffer strip and close to 100% after infiltration in the buffer zone using 'Alachlor' (2-Chloro-N-(2,6-diethylphenyl)-N-(methoxymethyl)acetamide).

Often used buffer species like poplar (*Populus* spp.) and willow (*Salix* spp.) are known for their ability to take up a wide range of pollutants, including pesticides and their degradation products, and immobilize them in woody parts of the tree [66].

#### 3.5. Buffer placement and establishment

Tomer et al. [67] describe buffer placement as the aspect that first and foremost determines if nutrient retention will be in the range of 10–30% or 70–100%. Riparian buffers should be placed along 1st and 2nd order streams after studying local hydrology, physically surveying local microtopography and soil type and avoid a purely map based standardized buffer design which is likely to be ineffective [54]. This is confirmed by Vidon et al. [48], who show the importance of localising 'hot spots' for nutrient retention and mobilisation in the landscape as well as 'hot moments' in the course of a year where pulses of nutrient exchange activity occur. Schmitt et al. [68] advised against buffers consisting only of grass strips, as they found that nonsediment-bound pollutants in runoff were not retained effectively. To which degree vegetation increases surface porosity and infiltration capacity is more important than actual buffer width [31]. This is supported by Mayer et al. [3], who also describe buffer width as less important.

Schultz et al. [43] describe establishment of a 20 m wide riparian buffer consisting of trees along the stream, a row of shrubs and a 7 m grass strip. 10 years later on, the system is described as efficient, easy to maintain and resilient to floods and other disturbances [32]. They dealt with the existing tile drains by rearranging the drains and collecting the outflow in a wetland with an area of 1% of the drained upland. Existing drainage will always have to be dealt with, as it negates most buffer effects. Grass strips should, according to Liu et al. [6], ideally have a width of 6 m and a slope of around 9% for optimal runoff dispersion and sediment retention. Stiff stemmed species that form mats are best suited, but forage grasses or grass mixtures for other purposes can also be used. Including catch crops like oilseed radish (Raphanus sativus L.) in the establishment phase may be beneficial to quickly soak up excess nutrients as it has very deep roots and a growth potential of up to 10 t ha<sup>-1</sup> DM [69]. Other suitable species in this respect are rye (Secale cereale L.), ryegrass (Lolium perenne L.), white mustard (Sinapis alba L.), chikory (Cichorium intybus L.) and woad (Isatis tinctoria L.), which will all help to establish ground cover, suppress aggressive weeds and prevent NO<sub>3</sub> leaching [70].

#### 3.6. Biodiversity

Apart from removing pesticides from runoff, buffer strips can reduce the need for pesticide applications by harbouring beneficial species [71,72]. Species dispersal between wooded areas and cropland is mostly one-sided from field to woodland, but establishment density is not high enough to create a problem of weeds spreading back later [73]. On the contrary, having a seed bank of non-harmful herbaceous plants close by reduces the establishment-opportunities for harmful weeds [74]. Stream shading by mature trees and shrubs together with addition of litter and debris creates a better habitat for aquatic organisms including fish [32]. According to findings by Piessens et al. [75], edge effects between landscape elements are measurable in a transition zone of up to 8 m, putting streams behind a 10 m wide productive buffer out of the direct influence from arable fields, thereby creating semi-natural conditions. Probably more important than these immediate effects is the way in which a landscape-level implementation of buffer strips would increase biodiversity by altering the landscape mosaic. This positive effect is attributable to an increase in edge-habitats at the interface (ecotone) between different habitats that generally are believed to be more species-rich as they may offer sustenance to species from both adjoining habitats as well as species particular to the specific ecotone [76]. Marshall et al. [77] conclude that management of landscape structure is equally important to habitat creation as landscape type and boundary structures have a statistically significant influence on species diversity. Modern land management has often reduced or removed the ecotones through contrast sharpening between landscape elements [78], as can be seen at the sharp interface of arable land and forestry plantations. Establishing three-zone buffers reintroduces the fuzziness at the edges of different land uses. Diversity in the forms of agriculture together with the connectedness of different semi-natural landscape elements are both important factors for biodiversity in agro-ecosystems [79] and productive buffers provide both.

The biodiversity effects of bioenergy crops are also mainly positive, be it energy grasses, SRC or SRF. Soil community biodiversity will benefit strongly from the presence of tree roots over large areas as root inputs play an important role in shaping the trophic composition in soil food webs [80]. Miscanthus and reed canary grass (P. arundinacea L.) offer very good foraging areas for seed eating birds in winter on the precondition that the field structure with boundaries and hedges is retained according to Semere and Slater [81]. They also found that small mammals profit from the good ground cover and that the field margins surrounding the biomass crops support high plant biodiversity, most likely due to low agrochemical inputs and untreated headlands. Thus, although a few open-field bird species are likely to be negatively affected and biomass crops may not attract any new species [82], they will be beneficial to most other species already present in semi-natural landscape elements.

#### 4. Findings: biomass production in buffers

#### 4.1. Grassland

Grass strips can be used for extensive grazing, production of fodder (hay, silage), biogas feedstock or biomass for bioenergy generation. Mixtures based on common ryegrass (L. perenne L.) or clover grass mixtures are likely to yield 2-10 t ha<sup>-1</sup> DM in a buffer strip setting [10,83] which would be sufficient for the

above uses. Reed canary grass (P. arundinacea L.) is a promising multipurpose species in areas where it is not considered invasive, as it forms dense mats, is stiff stemmed, can be used for grazing early in the growing season and is able to grow well on most soils. Christian et al. [60] report yields of 6-12 t ha<sup>-1</sup> DM for southern England dependent on provenience. Sheaffer et al. [61] describe high responsiveness of reed canary grass to N-fertilization, which will be considerable in a buffer strip.

#### 4.2. Short Rotation Forestry or coppice

Short Rotation Forestry (SRF) with a mix of species has its optimal rotation time for biomass production between 12 and 30 years depending on the species used [84-94]. This is also valid for willow (Salix spp.) and poplar (Populus spp.), but these species can be harvested with much shorter intervals in short rotation coppice (SRC), 1-5 years or 4-10 years respectively, making them easier to use in farming systems built on yearly rotations. All species suitable can be coppiced at least 2-3 times before the stubs die off or yields decrease significantly. Harvest should only happen after leaf fall as not to weaken the plants too much. Under the assumption that most buffer strips will be placed on fertile soils with a high influx of nutrients and dependent on species combination and growing conditions, an annual DM yield estimate of 5-8 t ha-1  $(6-18 \text{ m}^3 \text{ ha}^{-1})$  for SRF and up to 16 t ha<sup>-1</sup> (39 m<sup>3</sup> ha<sup>-1</sup>) for willow/poplar SRC can be made using data available in the

literature (Table 1). If the nutrient influx should decrease it is unlikely to reduce yields of woody biomass for the first ten years after establishment on ex-arable soils as the soil will be saturated with nutrients and even fast growing trees have much lower requirements than crops [95].

Leaving an undisturbed zone of vegetation on the stream side of riparian buffers will occasionally provide low quality timber of larger dimensions, but the zone itself will likely only have conservation value. Harvesting of biomass from the rest of the buffer can be done without temporary deterioration of stream water quality, provided no bare patches of soil are left [96].

# 5. Findings: buffers, landscape perceptions and management

#### 5.1. Landscape perceptions

Structured, open landscapes with hedges and small woodlands are appealing to most people: mixed deciduous trees are commonly associated with 'nature' and there is a preference for 'peaceful' landscapes. Peaceful landscapes are never wilderness, but managed in a non-obvious manner, either infrequently or non-mechanized like short rotation forestry, old forest grazing areas or extensively used meadows [97,98]. Buffer strips usually resemble natural structural landscape

Table 1 — Maximum biomass yield potentials from tree species suitable for short rotation forestry and short rotation coppice for which yield data were attainable [39,84—88,90,92—95,113—123]. Performance assumptions of m<sup>3</sup> and dry matter (DM) yield for fertile soils without nutrient or water limitations, as expected in riparian buffer zones.

Tree species	Latin name	Age of max. mean annual increment <sup>a</sup>	Max. mean annual increment, m <sup>3</sup> ha <sup>-1</sup>	Mean DM wood density, kg m <sup>-3</sup>	Max. mean annual DM, t ha <sup>-1</sup>
Field Maple	Acer campestre L.	15-25	7	750	5.3
Sycamore	Acer pseudoplatanus L.	30	11	590	6.5
Black Alder	Alnus glutinosa L.	15-20	15.5	490	7.6
Grey alder	Alnus incana L.	12-16	18.5	490	9.1
Green Alder	Alnus viridis L.	unknown <sup>b</sup>	5	570	2.9
Silver Birch	Betula pendula L.	15-30	11	630	6.9
Downey Birch	Betula pubescens L.	15-30	8	680	5.4
Hornbeam	Carpinus betulus L.	20-30	5	770	3.9
Common Ash	Fraxinus Excelsior L.	40-50	7	670	4.7
Poplar hybrids	Populus deltoides L.	unknown <sup>c</sup>	39	410	16
	based and other hybrids				
Aspen	Populus tremula L.	unknown	16	450	7.2
Aspen hybrids	Populus tremula L. based	unknown	23	450	10.3
Bird Cherry	Prunus avium L.	30	9	580	5.2
Common pear	Pyrus communis L.	10-15	7	680	4.8
Pendunculate Oak	Quercus robur L.	40	7	670	4.7
Sessile Oak	Quercus petraea L.				
Red oak	Quercus rubra L.	25	8	670	5.4
Black Locust	Robinia pseudoacacia L.	15	11	730	8.0
Willow hybrids	Salix viminalis L.	unknown <sup>d</sup>	27	520	14.0
	based and other hybrids				
Lime	Tilia cordata L.	30	11	520	5.7
	Tilia platyphyllos L.				
White Elm	Ulmus laevis L.	20-25	7	640	4.5

a Harvest age for best utilization of growth potential.

b Not commonly used for production purposes.

c Commonly 4-10-year SRC/SRF.

d Commonly 3-5-year SRC.

elements, are managed extensively and may thus meet these criteria of acceptability for the wider public.

Gradual implementation may not even be noticed by most people as the agricultural landscape changes constantly: Kristensen et al. [99] found that 8.4% of a 5000 ha agricultural area in southern Denmark underwent land use change over a period of 5 years, including removal of 14 km of shelterbelts and establishment of 20 km new shelterbelts.

#### 5.2. Farmers' decision making regarding landscape management

On the one hand, even though the linkages between agricultural practices and coastal water quality seem obvious when viewed from an ecosystem perspective, these linkages are not commonly recognized by land managers [100]. On the other hand, many farmers may be interested in the development of new ways of land management, especially if they deal with cost effective ways of preserving their resource base like maintaining soil fertility and minimising erosion [101]. The relationship between farm economics and landscape management is also rarely straightforward. A choice experiment study on energy crops in Sweden revealed that although willow growing would yield the highest income, it would not provide farmers with maximum utility as other factors like landscape impact and crop characteristics played an important role [102]. Also, because the farm and the farming landscape are an expression of the farmer's and his family's identity [103], economics alone is not able to explain all aspects of farm management. Battershill and Gilg [104] illustrate this by the finding that the same policy framework may have very different effects depending on the farmer: some farmers in their study on the uptake of environmentally friendly farming practices described Common Agricultural Policy (CAP), local or regional regulations, obligatory set-aside and general financial constraints as hindering the development, others as helping it. Thus, structural considerations are often not as important as attitudes and beliefs, as shown by farmers under financial pressure who intensify production while others in the same situation continue to extensify due to attitudinal commitment.

Regardless of the level of diversification on a farm, most farmers are interested in new land management practices when they hear of them, making research into farming systems and dissemination of knowledge in the research process a driver of land use change in itself [105]. Highly visible changes in landscape management practices that will alter the landscape mosaic (e.g. like installing shelterbelts and buffer strips on a larger scale) often require a local successful example set by a respected farmer [106]. 'Successful' in this context rarely refers to economic success but to a display of farming skill: Burton [103] describes farmers gauging each other's activities by the regularity of landscape features they produce, general appearance of crops or livestock and increases in yield; the latter more as a source of personal pride than for financial reasons. From this perspective, profitability is less important for a farmer's standing in the farming community than tidiness of the farm appearance. Regular landscapes tell a generation spanning success-story to farmers and are highly symbolic environments on a par with their economic value. The status of a whole farming family may thus change when new practices are being adopted that change the landscape appearance.

Risk, effectiveness, time demand and the professional challenge associated with new land management and conservation practices can be equally or more important than economics [107]. Rigid measures, for example agrienvironmental schemes that only require compliance [108], are of little interest to those farmers who have a focus on rational, efficient production and want to display 'good farming practice' that is measurable in things like straightness of tramlines, crop health or absence of weeds [109].

# 6. Synthesis: designing energy landscapes with buffers for biomass

Vegetated buffer zones will reduce the losses of nutrients and pesticides from agricultural land and may help to manage the nutrient and water cycles, mitigate flooding, enhance carbon sequestration, mitigate greenhouse gas emissions through fossil fuel substitution and play a role in enabling a net energy production from agriculture [15]. Thereby, buffers for biomass in temperate climate agricultural landscapes have a large potential for sustainable production of forage, fodder, biomass for bioenergy and sometimes timber. Based on the findings from the literature review in the previous sections, we suggest the implementation of energy landscapes with three-zoned buffers for biomass, as described in the following.

# 6.1. Three-zoned buffers for biomass (based on Schultz et al., [43])

As the most suitable buffer design, we suggest a three-zone structure consisting of a grass strip along the arable field or pasture, a zone with shrubs, short rotation forestry (SRF) or short rotation coppice (SRC), and a third zone along the lower edge or stream bank consisting of permanent and largely unmanaged woody vegetation.

#### 6.1.1. The grassland strip

The grass strip slows and spreads runoff, filters sediment, resists erosion by rill flow common in row crops, takes up nutrients during the growing season and furthers denitrification. It can be used to produce energy grasses, hay and silage, pasture for extensive grazing and biogas feedstock.

#### 6.1.2. The woodland strip

SRF/SRC provides the best conditions for infiltration of runoff and thereby retention of suspended sediment particles and removal of dissolved pollutants, immobilizes nutrients in woody biomass and greatly enhances denitrification potential. Production options for SRC are woodchips, for SRF additionally firewood, pulpwood and in case of more careful long-time management also sawlogs for parquet, furniture and special uses.

#### 6.1.3. The undisturbed zone

The undisturbed zone reduces bank erosion, protects the buffer structure during flood events, buffers maintenance

operations in the other two zones, immobilizes nutrients in woody biomass, has a high denitrification potential and can enhance stream ecology by shading and addition of debris and litter. Occasionally it may produce low quality timber of larger dimensions, mainly usable as firewood or for chipping.

#### 6.2. Hydrology measures

If space is limited due to the value of cropland as in most temperate European agricultural settings, there are options to slim the structure, although the focus then is conservation: a ditch can replace the grass strip and act as sedimentation basin from which overflowing water seeps through the buffer towards the stream; the buffer may be a combined structure composed of shade tolerant grasses and trees with light foliage such as birch (*Betula* spp.) or oak (*Quercus* spp.) provided the lower branches are removed to reduce shading.

Dealing with drainage is the most important issue as the presence of tile drains negates most buffer effects by providing a fast bypass for water to the stream. Rerouting the drains into a constructed wetland is an elegant but costly solution. Breaking the drains and collecting the water in a ditch on the field side of the buffer is a promising and cheap approach, the function is as described above. In flat areas it may be a good idea to create the ditch in the middle of a buffer consisting of species with high water demands to prevent waterlogging in the field in the growing season. Standing water in the ditch will also enhance denitrification.

Species choice seems not to be limited by nutrient uptake characteristics and should be guided by local growing conditions, management goals and, if possible, rooting behaviour to achieve effective utilization of the available rooting space.

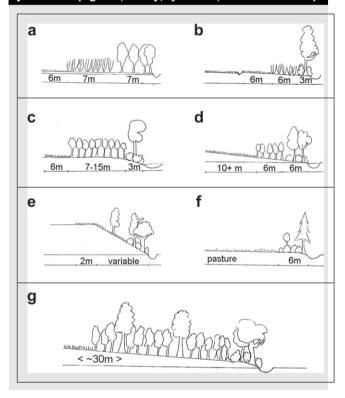
Riparian buffer strips can be supplemented with upland buffers in the form of shelterbelts following the contour lines to delay the hydrologic response time during heavy rainfall events. Apart from reducing runoff and erosion by acting as a sink for overland flow, another benefit of additional contour buffers would be to capture sediment-bound P before it reaches the riparian zone where the conditions for turning particulate P into leachable, biologically active P are favourable.

#### 6.3. Buffer design scenarios

Depending on topography, production goal, harvesting technology, local markets, conservation aim and personal preferences, many different buffer designs can be created.

#### 6.3.1. High energy yield buffers on very low slopes

On mainly flat areas (some slope towards the stream is necessary) the buffer system can be optimized for high energy yield and a high degree of mechanisation without compromising buffer functioning by using fast growing grass, SRC and SRF species with a zone-width adjusted for standard grass harvesting equipment, willow/poplar coppice machinery and harvester crane reach. Species options include reed canary grass (P. arundinacea L.), willow hybrids (Salix spp.), poplar hybrids (Populus spp.), grey or black alder (Alnus incana L., Alnus glutinosa L.) (Table 2, Fig. a). Table 2 - Implementation options for productive threezone buffers between arable fields and water courses. Suggested zone-width is adjusted for standard harvesting equipment, production goal and buffer function. Fig. a: high energy yield buffer with energy grass, willow/alder SRC and SRF on very low slope optimized for fully mechanized harvesting on areas with low erosion risk, therefore very small undisturbed zone; Fig. b: ditch for drainage water retention, high yield energy grass, poplar/alder SRC/SRF and undisturbed zone; Figs. c and d: multipurpose buffers on varying slopes with grass mixtures and multi-species SRF; Figs. e and f: extensive systems for limited grazing/browsing and firewood production for on-farm use, Fig. g: multipurpose woodland buffer with long-term focus on forestry options consisting of grass mixture, multispecies SRF and combined higher value timber production (e.g. ash, cherry, sycamore, other hardwoods).



Existing drains can be dealt with by breaking them with a ditch on the field side of the buffer from where the water then seeps through the buffer towards the stream. As buffer integrity is very important to avoid severe erosion problems when using this method, an undisturbed zone with a longer rotation time should be included. Species options for the resulting wet conditions: reed canary grass (P. arundinacea L.), willow hybrids (Salix spp.), poplar hybrids (Populus spp.), grey or black alder (A. incana L., A. glutinosa L.), aspen (Populus tremula L.), downey birch (Betula pubescens L.), white elm (Ulmus laevis L.) (Table 2, Fig. b). The grass strip may be replaced by the ditch acting as sedimentation basin depending on local conditions. At the lower end of a catchment, the drainage water yield from the upland can make this approach unfeasible. Constructed wetlands or filters may be the only usable option.

# ARTICLE IN PRESS

6.3.2. Multipurpose buffers on low to intermediate slopes Where a buffer system of lower management intensity and with more production options is desired, a multipurpose buffer based on grassland species and SRF can be established. Energy grasses can be replaced by forage or wildlife mixtures or mixtures optimized for use in biogas plants. Choice of species is limited only by local soil conditions. With increasing slope, the grass strip needs to be widened and the species should be more stiff stemmed to resist the increasing runoff amount and velocity. SRF production options range from woodchip over firewood and pulpwood to medium quality sawlogs (Table 2, Figs. c and d).

#### 6.3.3. Extensively managed buffers

On steep slopes the main buffer aim will be prevention of erosion and loss of particulate P in runoff. Scattered trees with light foliage over stiff stemmed grass can be used to maximize infiltration capacity. Energy production is limited to firewood for on-farm use with an option for limited grazing and browsing. Species options: silver birch (B. pendula L.), sessile or pendunculate oak (Quercus petraea L., Quercus robur L.), black locust (Robinia pseudoacacia L.), field maple (Acer campestre L.) (Table 2, Fig. e).

Extensive pasture systems on any slope can be amended with buffers designed for production of firewood and timber for on-farm use without limitations on species choice. These buffers consist of a mixture of trees and shrubs and are largely undisturbed (Table 2, Fig. f).

#### 6.3.4. Woodland buffers

Where space is not too limited and actual forestry is of interest, a historical land management system redesigned for use in a productive buffer zone is an option with added high conservation value. It consists of a grass strip with a wildlife or forage grass mixture and SRF in the understorey with valuable and well-maintained trees evenly spaced throughout the buffer. Production options range from woodchip to veneer, depending on management intensity. Species options for high value production: bird cherry (*Prunus avium L.*), sycamore (*Acer pseudoplatanus L.*), silver birch (*B. pendula L.*), common ash (*Fraxinus excelsior L.*), black alder (*A. glutinosa L.*), oak (*Quercus spp.*) (Table 2, Fig. g).

# 6.4. On-farm costs and benefits of the energy landscapes approach

In summary, to compare costs and benefits of the seven types of three-zoned buffers presented in Table 2, the energy balances (i.e. the net energy yields) and gross margins of the buffer systems were estimated per hectare and compared to standard winter wheat production (Table 3). Indicative energy balances were derived from Dalgaard et al. [15,110], together with economic figures from The Danish Advisory Service [111] and yield estimates from Jørgensen et al. [112,9]. The results show net energy yields between 48 and 104 MJ  $ha^{-1}a^{-1}$ , corresponding to 32-69% of the net energy yield from winter wheat for Combined Heat and Power (CHP) and gross margins between 91 and 267  $\in$  ha<sup>-1</sup> a<sup>-1</sup> (675–1988 DKK, conversion factor 7.44 on 09/05/2012) corresponding to 15-44% of the gross margin from standard winter wheat production. Consequently, the valuation of the other benefits listed for buffers should be compared to those of the substituted crop production, together with the energy balances and gross margins of Table 3. For example, the Water Framework Directive [14] in the EU and other regulations concerning water quality

Table 3 – Estimated conservative key figures and overall energy balances (i.e. the energy yield minus the energy input) and gross margins for the seven types of three-zoned buffers illustrated in Table 2 (Fig. a–g), compared to standard winter wheat production.

Production system (% of area):	Buffer land use types						Overall energy	
	In rotation	Grass/clover <sup>a</sup>	Pasture	SRC	SRF <sup>b</sup>	Undisturbed <sup>c</sup>	balance (MJ ha <sup>-1</sup> a <sup>-1</sup> )	gross margin (€ ha <sup>-1</sup> a <sup>-1</sup> ) <sup>f</sup>
Winter wheat <sup>d</sup>	100%						150	605
a) High energy yield		30%		35%	35%		104	267
b) High energy yield + drainage ditch		35%		35%		30%	76	259
c) Multipurpose, intermediate slope			30%		55%	15%	66	177
d) Multipurpose, pronounced slope			50%		25%	25%	48	227
e) Extensive, steep slope			20%		70%	10%	74	151
f) Extensive, slope independent			70%		20%	10%	53	303
g) Woodland, slope independent					90%	10%	83	90
Key figures:								
Dry matter yield (t $ha^{-1}a^{-1}$ )	10	8	5	9	6	0		
Energy yield (MJ ha <sup>-1</sup> a <sup>-1</sup> ) <sup>e</sup>	170	90	55	150	100	0		
Energy input (MJ $ha^{-1}a^{-1}$ )	20	14	5	10	8	0		
Energy Balance (MJ ha <sup>-1</sup> a <sup>-1</sup> )	150	76	50	140	92	0		
Gross margin (€ ha <sup>-1</sup> a <sup>-1</sup> ) <sup>f</sup>	605	538	403	202	101	0		

a For biogas.

b Including firewood and timber production.

c Including ditches.

d Energy yield for CHP.

e Metabolisable energy yield for pasture grassing.

f Converted from DKK with factor 7.44 from 09/05/2012.

### ARTICLE IN PRESS BIOMASS AND BIOENERGY XXX (2012) 1-15

conservation require new developments in farming systems if targets are to be met. Best management practice solutions in the existing systems have mostly been exhausted and there are several reasons why energy landscapes with buffers could be attractive to farmers.

Farm economics - price volatility in biomass is low, providing a stable source of income that will be increasingly competitive as fossil fuels get more expensive. Taking land out of the yearly crop rotation will lead to savings on fuel and fertilizer, using the herbaceous biomass as feedstock in a biogas plant will also lead to production of fertilizer, further reducing demand. This option is especially attractive for organic agriculture as it reduces dependence on off-farm sources of (non-organic) manure. There are possible savings on agrochemicals due to the beneficial effects of shelterbelts, hedgerows and buffer strips on pest antagonists. For livestock farmers it can lead to savings in animal housing costs as the animals can stay out for longer periods of the year due to the shelter effect of established buffers. In non-sensitive areas installation of effective buffers may allow farming intensification or at least maintenance of the status quo on the remaining land. The value of sporting rights for hunting and fishing will increase as wildlife diversity and game and fish numbers increase along with improved landscape aesthetics.

Time management – forestry or coppice work mainly falls into the period of lowest on-farm workload and, in the event of unfavourable weather or market conditions, can be postponed unlike crop management. Buffer management can be contracted out to service providers. At the same time, landscape structures like shelterbelts and buffers are useful in streamlining field layout.

Personal preferences — unlike most agri-environmental schemes in use today for promoting environmentally friendly farming, buffers for biomass are a production orientated system leaving the 'how' to the farmer and allowing for a sense of ownership. Many farmers also value hunting and fishing opportunities. The use of buffers creates a regular, park like landscape mosaic with neat boundaries and straight lines that looks peaceful and cared for. Additionally, this display of skill and good land stewardship is highly visible due to the height and extent of established buffer structures.

#### 7. Discussion and future work programme

The described three-zone buffer systems are very versatile and can be adapted to fit into most farm settings and will have a positive effect on surface water quality even though the exact catchment wide effect is difficult to predict. However, although promising, what is still needed to inform policymaking is a thorough cost—benefit analysis of farm scale and landscape scale buffer implementation. Most important in this respect is data on possible yields of different suitable species in a buffer implementation along with research into optimization of buffer harvesting operations. Towards this aim, a research site of 0.2 ha was established in May 2011 on a farm in eastern Jutland using the buffer design defined in Table 2, Fig. b and Fig. 2. Species used are reed canary grass (P. *arundinacea L.*), grey alder (A. *incana L.*) for SRF and black alder (A. glutinosa L.) for stream bank protection in the undisturbed



Fig. 2 – Buffer construction. 3-zone buffer under construction May 2011 on farmland near Odder, eastern Jutland, Denmark. Layout following Table 2, Fig. b: drains broken by ditch in a distance of 10 m from the stream. Buffer structure side of ditch approximately 30 cm lower than field side to avoid ponding.

zone. Taking into account the factors described in the literature review findings, buffer layout and placement, conservation and production aim and future management were agreed upon between the authors, the land owner, the Danish agricultural advisory service, a forest service provider, a local entrepreneur and the municipality (Fig. 3).



Fig. 3 – Established buffer. Same site as Fig. 2, September 2011. Buffer is well-established with 3 m reed canary grass (already a darker shade of green where in direct contact with nutrient enriched drainage water), 6 m of grey alder and one row of black alder for stream bank protection. First benefit described by farmer is improved hunting as roe deer are attracted to the site. Right side: 30 cm deep mulching with straw to suppress weeds and promote tree growth was successfully tested on a part of the structure. [For interpretation of the references to colour in this figure legend, the reader is referred to the web version of this article.]

### ARTICLE IN PRESS BIOMASS AND BIOENERGY XXX (2012) 1-15

Biomass energy production in buffer systems will have a much lower landscape impact than large plantations as buffers follow the topography. How all the different buffer types described under Section 6.3. can be placed into landscapes is currently being mapped in collaboration with local farmers for a  $6 \times 6$  km agricultural research landscape in central Jutland, Denmark. Placing all buffer types along the few streams in the area of such a small landscape will not be economical but will illustrate the three-zone buffer system's versatility and provide the basis for a tentative calculation of the achievable nutrient retention in a real farming landscape. Furthermore, this will enable a first cost-benefit analysis and scenario building, including visualization of landscape impacts. Successful implementation will require a landscape scale approach, preferably with farmer cooperations to increase efficiency of management operations. If of sufficient quantity, most of the SRC- and SRF-related work can be contracted out to specialized service providers, saving the farmer investment in special equipment and personal effort. Buffers defined as productive multipurpose elements of energy landscapes rather than a single-purpose conservation measure may therefore be a viable way towards fulfilling conservation needs while respecting farmers' authority as land managers, especially since the focus is not on removing but using expensive excess nutrients in landscape structures that happen to prevent those nutrients reaching surface waters. This would also enable farmers to proactively diversify their farming operations with the side-effect of fulfilling legislative obligations under the EU Water Framework Directive [14]. Finally, using productive buffers does not equate to losing valuable farmland to unproductive conservation measures or large scale conversion of cropland to biomass production with perennials, both being something most farmers are keen to avoid.

One of the main obstacles to wider implementation of productive buffers is the artificial divide between forestryrelated and agricultural policies that make the use of agroforestry practices unattractive due to the lack of specific grant-schemes or subsidies. Although the system can be designed to fit under some schemes, this is complex and unwieldy, depriving it of its main strength, versatility. This could be remedied relatively easily by adjusting agricultural policies towards supporting agroforestry practices. Another problem is the marketability of biomass for bioenergy from small scale, local production. This is mainly a problem of infrastructure thresholds: as an example, local district heating plants or combined heat and power plants can create a market for these products by upgrading their boilers to co-fire biomass and enter into long-term contracts with any interested farmers. The same holds true for biogas plants. A third way of increasing the use of buffers could be direct compensation for farmers for the provision of ecosystem services to the general benefit of local communities, tourism and fisheries, namely flood risk mitigation and restoration of water quality in lakes and coastal waters. Further research will focus on the possibility of the system being economically viable by itself on a landscape scale, eliminating the dependency on subsidies by offering an interesting way of diversifying a farm business.

#### 8. Conclusion

Buffer strips on agricultural land designed for combined biomass production, diffuse pollution mitigation and biodiversity conservation using the versatile three-zoned design presented here offer a promising way forward towards achieving a higher degree of resilience and sustainability in temperate European agriculture where farmland is expensive and where unproductive buffer zones are an annoyance to most farmers. Carefully placed and established correctly they are efficient in reducing flood risk, sediment load and the leaching of nitrates, phosphorus and pesticides to surface waters. At the same time there is a substantial potential for the economical production of biomass for fuel, biogas feedstock and to a degree livestock feed that could become a valuable asset in on-farm nutrient cycling and farm business diversification; especially if agricultural policies dis-incentivising agroforestry systems were adapted to accommodate this kind of land use and farmer cooperatives were to be promoted. The presented buffer system has been shown to work in the field and provides the land manager with a design toolbox rather than a prescription, allowing for a much greater sense of ownership than most agri-environmental schemes in use today. Additionally, bioenergy production in buffers designed specifically for local conditions does not reduce the amount of cropland available for food production, increasing the chance for internalization of the system in day-to-day farming practice.

#### Acknowledgements

The research site was established in collaboration with Videncentret for Landbrug, VFL [the Danish Agricultural Advisory Service] supported by the European Agricultural Fund for Rural Development (EAFRD), the Danish Ministry of Food, Agriculture and Fisheries and the Aarhus University Research Foundation. The authors would like to thank the local land owners, entrepreneurs and Skovdyrkerforeningen Midt [the mid-Danish Forest Growers' Association] for fruitful collaboration. Many thanks also to our anonymous reviewers for highly useful constructive criticism and valuable suggestions.

#### REFERENCES

- Peterjohn WT, Correll DL. Nutrient dynamics in an agricultural watershed: observations on the role of a riparian forest. Ecology 1984;65(5):1466-75.
- [2] d'Arge RC. The energy squeeze and agricultural growth. In: Jeske WE, editor. Economics, ethics, ecology: roots of productive conservation. Soil Conservation Society of America; 1981. p. 99–105.
- [3] Mayer PM, Reynolds SK, McCutchen MD, Canfield TJ. Metaanalysis of nitrogen removal in riparian buffers. J Environ Qual 2007;36(4):1172–80.
- [4] Dorioz JM, Wang D, Poulenard J, Trévisan D. The effect of grass buffer strips on phosphorus dynamics – a critical review and synthesis as a basis for application in agricultural landscapes in France. Agr Ecosyst Environ 2006; 117(1):4–21.

# ARTICLE IN PRESS

- [5] Hoffmann CC, Kjaergaard C, Uusi- Kämmpä J, Hansen HCB, Kronvang B. Phosphorus retention in riparian buffers: review of their efficiency. J Environ Qual 2009;38(5): 1942–55.
- [6] Liu X, Zhang X, Zhang M. Major factors influencing the efficacy of vegetated buffers on sediment trapping: a review and analysis. J Environ Qual 2009;37(5):1667–74.
- [7] Osborne LL, Kovacic DA. Riparian vegetated buffer strips in water-quality restoration and stream management. Freshwater Biol 1993;29(2):243–58.
- [8] Zhang X, Liu X, Zhang M, Dahlgren RA, Eitzel M. A review of vegetated buffers and a meta-analysis of their mitigation efficacy in reducing nonpoint source pollution. J Environ Qual 2010;39(1):76–84.
- [9] Jørgensen U, Dalgaard T, Kristensen ES. Biomass energy in organic farming – the potential role of short rotation coppice. Biomass Bioenerg 2005;28(2):237–48.
- [10] Callesen I, Gronheit PE, Østergård H. Optimization of bioenergy yield from cultivated land in Denmark. Biomass Bioenerg 2010;34(9):1348–62.
- [11] Kronvang B, Andersen HE, Børgesen C, Dalgaard T, Larsen SE, Bøgestrand J, et al. Effects of policy measures implemented in Denmark on nitrogen pollution of the aquatic environment. Environ Sci Pol 2008;11(2):144–52.
- [12] Kronvang B, Windolf J, Grant R, Andersen HE, Thodsen H, Ovesen N, et al. Linking monitoring and modelling for river basin management: Danish experience with combating nutrient loadings to the aquatic environment from point and non-point sources. Sci China Ser E 2009;52(11):3335–47.
- [13] Conley DJ, Carstensen J, Ærtenbjerg G, Christensen PB, Dalsgaard T, Hansen JLS, et al. Long-term changes and impacts of hypoxia in Danish coastal waters. Ecol Appl 2007;17(5):165–84.
- [14] European Community. Directive 2000/60/EC of the European Parliament and of the Council of 23 October 2000 establishing a framework for Community action in the field of water policy. Off J Eur Comm 2000;L327:1–72.
- [15] Dalgaard T, Olesen JE, Petersen SO, Petersen BM, Jørgensen U, Kristensen T, et al. Developments in greenhouse gas emissions and net energy use in Danish agriculture – how to achieve substantial CO<sub>2</sub> reductions? Environ Pollut 2011;159(11):3193–203.
- [16] Bachmair S, Weiler M, Nützmann G. Controls of land use and soil structure on water movement: lessons for pollutant transfer through the unsaturated zone. J Hydrol 2009; 369(3–4):241–52.
- [17] Caubel V, Grimaldi C, Merot P, Grimaldi M. Influence of a hedge surrounding bottomland on seasonal soil-water movement. Hydrol Process 2003;17(9):1811–21.
- [18] Hofmann B, Both S, Tischer S, Christen O. Beeinflussung physikalischer Bodeneigenschaften und des Kohlenstoffgehaltes im Boden durch Aufforstung von ehemals landwirtschaftlich genutzten Flächen im Gebiet des "Süßen Sees" Seeburg [Soil physical properties and soil carbon content as influenced by afforestation of areas formerly used for agriculture in the 'Suesser See' area Seeburg]. Mitt Dtsch Bodenkdl Ges 2005;107:53–4 [in German].
- [19] Carroll ZL, Bird SB, Emmett BA, Reynolds B, Sinclair FL. Can tree shelterbelts on agricultural land reduce flood risk? Soil Use Manag 2004;20(3):357–9.
- [20] Christen B. Tree root influences on soil physical properties under shelterbelts on pasture: design and evaluation of an approach using dye staining [dissertation]. Bangor, UK: University of Wales, Bangor; 2007.
- [21] Liang W-L, Kosugi K, Mizuyama T. A three-dimensional model of the effect of stemflow on soil water dynamics around a tree on a hillslope. J Hydrol 2009;366(1–4):62–75.

- [22] Olszewska M, Smal H. The effect of afforestation with scots pine (Pinus sylvestris L.) of sandy post-arable soils on their selected properties. I. Physical and sorptive properties. Plant Soil 2008;305(1–2):157–69.
- [23] Both S, Tischer S, Tanneberg H, Hofmann B, Christen O. Beeinflussung von fruchtbarkeitsrelevanten Bodeneigenschaften durch Aufforstung ehemals landwirtschaftlich genutzter Flächen [Influence of afforestation of former agricultural areas on soil properties relevant for soil fertility]. Kongressband Freiburg 2006. In: VDLUFA-Schriftenreihe, vol. 62; 2007. p. 359–61 [in German].
- [24] Marshall MR, Francis OJ, Frogbrook ZL, Jackson BM, McIntyre N, Reynolds B, et al. The impact of upland land management on flooding: results from an improved pasture hillslope. Hydrol Process 2009;23(3):464–75.
- [25] Ryszkowski L, Kędziora A. Modification of water flows and nitrogen fluxes by shelterbelts. Ecol Eng 2007;29(4): 388–400.
- [26] Burt TP, Pinay G, Matheson FE, Haycock NE, Butturini A, Clement JC, et al. Water table fluctuations in the riparian zone: comparative results from a pan-European experiment. J Hydrol 2002;265(1–4):129–48.
- [27] Dougherty MC, Thevathasan NV, Gordon AM, Lee H, Kort J. Nitrate and Escherichia coli NAR analysis in tile drain effluent from a mixed tree intercrop and monocrop system. Agr Ecosyst Environ 2009;131(1):77–84.
- [28] Dhondt K, Boeckx P, van Cleemput O, Hofman G. Quantifying nitrate retention processes in a riparian buffer zone using the natural abundance of  $^{15}$ N in NO<sub>3</sub><sup>-</sup>. Rapid Commun Mass Spectrom 2003;17(23):2597–604.
- [29] Duchemin M, Hogue R. Reduction in agricultural non-point source pollution in the first year following establishment of an integrated grass/tree filter strip system in southern Quebec (Canada). Agr Ecosyst Environ 2009;131(1-2):85-97.
- [30] Hefting M, Beltman B, Karssenberg D, Rebel K, van Riessen M, Spijker M. Water quality dynamics and hydrology in nitrate loaded riparian zones in the Netherlands. Environ Pollut 2006;139(1):143–56.
- [31] Mankin KR, Ngandu DM, Barden CJ, Hutchinson SL, Geyer WA. Grass-shrub riparian buffer removal of sediment, phosphorus, and nitrogen from simulated runoff. J Am Water Resour Assoc 2007;43(5):1108–16.
- [32] Schultz RC, Isenhart TM, Simpkins WW, Colletti JP. Riparian forest buffers in agroecosystems – lessons learned from the Bear Creek watershed, central Iowa, USA. Agroforest Syst 2004;61(1):35–50.
- [33] Cooper AB, Smith CM, Smith MJ. Effects of riparian set-aside on soil characteristics in an agricultural landscape: implications for nutrient transport and retention. Agr Ecosyst Environ 1995;55(1):61–7.
- [34] Bedard-Haughn A, Tate KW, van Kessel C. Using Nitrogen-15 to quantify vegetative buffer effectiveness for sequestering nitrogen in runoff. J Environ Qual 2004;33(6): 2252–62.
- [35] Addy KL, Gold AJ, Groffman PM, Jacinthe PA. Ground water nitrate removal in subsoil of forested and mowed riparian buffer zones. J Environ Qual 1999;28(3):962–70.
- [36] Seitzinger S, Harrison JA, Böhlke JK, Bouwman AF, Lowrance R, Peterson B, et al. Denitrification across landscapes and waterscapes: a synthesis. Ecol Appl 2006; 16(6):2064–90.
- [37] Polomski J, Kuhn N. Wurzelsysteme [Root systems]. Bern, Stuttgart, Vienna: Haupt; 1998 [in German].
- [38] Tufekcioglu A, Raich JW, Isenhart TM, Schultz RC. Biomass, carbon and nitrogen dynamics of multi-species riparian buffer within an agricultural watershed in Iowa, USA. Agroforest Syst 2003;57(3):187–98.

- [39] Uri V, Vares A, Tullus H, Kanal A. Above-ground biomass production and nutrient accumulation in young stands of silver birch on abandoned agricultural land. Biomass Bioenerg 2007;31(4):195–204.
- [40] Uri V, Lõhmus K, Kund M, Tullus H. The effect of land use type on net nitrogen mineralization on abandoned agricultural land: silver birch stand versus grassland. For Ecol Manag 2008;255(1):226–33.
- [41] Fortier J, Gagnon D, Truax B, Lambert F. Nutrient accumulation and carbon sequestration in 6-year-old hybrid poplars in multiclonal agricultural riparian buffer strips. Agr Ecosyst Environ 2010;137(3):276–87.
- [42] Bhattarai R, Kalita PK, Patel MK. Nutrient transport through a vegetative filter strip with subsurface drainage. J Environ Manage 2009;90(5):1868–76.
- [43] Schultz RC, Colletti JP, Isenhart TM, Simpkins WW, Mize CW, Thompson ML. Design and placement of a multispecies riparian buffer strip system. Agroforest Syst 1995; 29(3):201–26.
- [44] Wriedt G, Spindler J, Neef T, Meißner R, Rode M. Groundwater dynamics and channel activity as major controls of in-stream nitrate concentrations in a lowland catchment system? J Hydrol 2007;343(3–4):154–68.
- [45] Firestone MK, Davidson EA. Microbiological basis of NO and N2O production and consumption in soil. In: Andrea MO, Schimel DS, editors. Exchange of trace gases between terrestrial ecosystems and the atmosphere. New York: Wiley; 1989. p. 7–21.
- [46] Hefting MM, Bobbink R, de Caluwe H. Nitrous oxide emission and denitrification in chronically nitrate-loaded riparian buffer zones. J Environ Qual 2003;32(4):1194–203.
- [47] DeSimone J, Macrae ML, Bourbonniere RA. Spatial variability in surface N<sub>2</sub>O fluxes across a riparian zone and relationships with soil environmental conditions and nutrient supply. Agr Ecosyst Environ 2010;138(1–2):1–9.
- [48] Vidon P, Allan C, Burns D, Duval TP, Gurwick N, Inamdar S, et al. Hot spots and hot moments in riparian zones: potential for improved water quality management. J Am Water Resour Assoc 2010;46(2):278–98.
- [49] Diebel MW, Maxted JT, Robertson DM, Han S, Zanden MJV. Landscape planning for agricultural nonpoint source pollution reduction III: assessing phosphorus and sediment reduction potential. Environ Manage 2009;43(1): 69–83.
- [50] Pinho AP, Morris LA, Jackson CR, White WJ, Bush PB, Matos AT. Contaminant retention potential of forested filter strips established as SMZs in the Piedmont of Georgia. J Am Water Resour Assoc 2008;44(6):1564–77.
- [51] Rao NS, Easton ZM, Schneiderman EM, Zion MS, Lee DR, Steenhuis TS. Modelling watershed-scale effectiveness of agricultural best management practices to reduce phosphorus loading. J Environ Manage 2009;90(3): 1385–95.
- [52] Sharpley AN, McDowell RW, Kleinmann PJA. Phosphorus loss from land to water: integrating agricultural and environmental management. Plant Soil 2001;237(2): 287–307.
- [53] Jarvis NJ. A review of non-equilibrium water flow and solute transport in soil macropores: principles controlling factors and consequences for water quality. Eur J Soil Sci 2007;58(3): 523–46.
- [54] Sheppard SC, Sheppard MI, Long J, Sanipelli B, Tait J. Runoff phosphorus retention in vegetated field margins on flat landscapes. Can J Soil Sci 2006;86(5):871–84.
- [55] Schoonover JE, Williard KWJ, Zaczek JJ, Mangun JC, Carver AD. Nutrient attenuation in agricultural surface runoff by riparian buffer zones in Southern Illinois, USA. Agroforest Syst 2005;64(2):169–80.

- [56] Daniels RB, Gilliam JW. Sediment and chemical load reduction by grass and riparian filters. Soil Sci Soc Am J 1996;60(1):246–51.
- [57] Kelly JM, Kovar JL, Sokolowsky R, Moorman TB. Phosphorus uptake during four years by different vegetative cover types in a riparian buffer. Nutr Cycl Agroecosys 2007;78(3): 239–51.
- [58] Stutter MI, Langan SJ, Lumsdon DG. Vegetated buffer strips can lead to increased release of phosphorus to waters: a biogeochemical assessment of the mechanisms. Environ Sci Technol 2009;43(6):1858–63.
- [59] Räty M, Uusi-Kämmpä J, Yli-Halla M, Rasa K, Pietola L. Phosphorus and nitrogen cycles in the vegetation of differently managed buffer zones. Nutr Cycl Agroecosys 2009;86(1):121–32.
- [60] Christian DG, Yates NE, Riche AB. The effect of harvest data on the yield and mineral content of Phalaris arundinacea L (reed canary grass) genotypes screened for their potential as energy crops in southern England. J Sci Food Agr 2006;86(8): 1181–8.
- [61] Sheaffer CC, Rosen CJ, Gupta SC. Reed canary grass forage yield and nutrient uptake on a year-round wastewater application site. J Agron Crop Sci 2008;194(6):465–9.
- [62] Sabbagh GJ, Fox GA, Kamanzi A, Roepke B, Tang J-Z. Effectiveness of vegetative filter strips in reducing pesticide loading: quantifying pesticide trapping efficiency. J Environ Qual 2009;38(2):762–71.
- [63] Otto S, Vianello M, Infantino A, Zanin G, di Guardo A. Effect of a full-grown vegetative filter strip on herbicide runoff: maintaining of filter capacity over time. Chemosphere 2008; 71(1):74–82.
- [64] Lin CH, Lerch RN, Garrett HE, George MF. Incorporating forage grasses in riparian buffers for bioremediation of atrazine, isoxaflutole and nitrate in Missouri. Agroforest Syst 2004;63(1):91–9.
- [65] Lowrance R, Vellidis G, Wauchope RD, Gay P, Bosch DD. Herbicide transport in a managed riparian forest buffer system. Trans ASAE 1997;40(4):1047–57.
- [66] Licht LA, Isebrands JG. Linking phytoremediated pollutant removal to biomass economic opportunities. Biomass Bioenerg 2005;28(2):203–18.
- [67] Tomer MD, Dosskey MG, Burkart MR, James DE, Helmers MJ, Eisenhauer DE. Methods to prioritize placement of riparian buffers for improved water quality. Agroforest Syst 2009; 75(1):17–25.
- [68] Schmitt TJ, Dosskey MG, Hoagland KD. Filter strip performance and processes for different vegetation, widths and contaminants. J Environ Qual 1999;28(5): 1479–89.
- [69] Sundermeier A. Oilseed radish cover crop. Wood County, OH: Ohio State University Extension; 2008. 3 pp.. Fact Sheet SAG-5-08.
- [70] Østergaard HS, Thorup-Kristensen K. Efterafgrøder hvilke skal jeg vælge? [Catch-crops, which shall I choose?] Aarhus, DK: DLBR, Planteproduktion; 2008 Jan. Pjece No.: 24062. 20 pp.. [in Danish].
- [71] Peng RK, Incoll LD, Sutton SL, Wright C, Chadwick A. Diversity of airborne arthropods in a silvoarable agroforestry system. J Appl Ecol 1993;30(3):551–62.
- [72] Tscharntke T, Steffan-Dewenter I, Kruess A, Thies C. Contribution of small habitat fragments to conservation of insect communities of grassland-cropland landscapes. Ecol Appl 2002;12(2):354–63.
- [73] Devlaeminck R, Bossuyt B, Hermy M. Seed dispersal from a forest into adjacent cropland. Agr Ecosyst Environ 2005; 107(1):57–64.
- [74] Moonen AC, Marshall EJP. The influence of sown margin strips, management and boundary structure on

herbaceous field margin vegetation in two neighbouring farms in southern England. Agr Ecosyst Environ 2001;86(2): 187–202.

- [75] Piessens K, Honnay O, Devlaeminck R, Hermy M. Biotic and abiotic edge effects in highly fragmented heathlands adjacent to cropland and forest. Agr Ecosyst Environ 2006; 114(2–4):335–42.
- [76] Marshall EJP, Moonen AC. Field margins in northern Europe: their functions and interactions with agriculture. Agr Ecosyst Environ 2002;89(1):5–21.
- [77] Marshall EJP, West TM, Kleijn D. Impacts of agrienvironment field margin prescription on the flora and fauna of arable farmland in different landscapes. Agr Ecosyst Environ 2006;113(1–4):36–44.
- [78] Fry G, Sarlöv-Herlin I. The ecological and amenity functions of woodland edges in the agricultural landscape: a basis for design and management. Landscape Urban Plan 1997; 37(1–2):45–55.
- [79] Billeter R, Liira J, Bailey D, Bugter R, Arens P, Augenstein I, et al. Indicators for biodiversity in agricultural landscapes: a pan-European study. J Appl Ecol 2008;45(1):141–50.
- [80] Keith AM, Brooker RW, Osler GHR, Chapman SJ, Burslem DFRP, van der Wal R. Strong impacts of belowground tree inputs on soil nematode trophic composition. Soil Biol Biochem 2009;41(6):1060–5.
- [81] Semere T, Slater FM. Ground flora, small mammal and bird species diversity in miscanthus (Miscanthus  $\times$  giganteus) and reed canary-grass (Phalaris arundinacea) fields. Biomass Bioenerg 2007;31(1):20–9.
- [82] Bellamy PE, Croxton PJ, Heard MS, Hinsley SA, Hulmes L, Hulmes S, et al. The impact of growing miscanthus for biomass on farmland bird populations. Biomass Bioenerg 2009;33(2):191–9.
- [83] Dansk Landbrugsrådgivning, Landscentret, Planteavl. Håndbog i plantedyrkning 2006/07. Skejby, DK: Landbrugsforlaget; 2006. 224 pp.. [in Danish].
- [84] Ebert H-P. Die Behandlung seltener Baumarten [Management of rare tree species]. In: Schriftenreihe der Fachhochschule Rottenburg, vol. 08. Rottenburg, DE: Fachhochschule Rottenburg; 1999. 246 pp.. [in German].
- [85] Ebert H-P. Die Behandlung von nicht häufig vorkommenden Baumarten (Nebenbaumarten) [Management of uncommon tree species]. In: Schriftenreihe der Fachhochschule Rottenburg, vol. 10. Rottenburg, DE: Fachhochschule Rottenburg; 1999. 177 pp.. [in German].
- [86] Ebert H-P. Die Behandlung von häufig vorkommenden Baumarten (Hauptbaumarten) [Management of common tree species]. In: Schriftenreihe der Fachhochschule Rottenburg, vol. 14. Rottenburg (DE): Fachhochschule Rottenburg; 1999. 129 pp.. [in German].
- [87] Ferm A. Birch production and utilization for energy. Biomass Bioenerg 1993;4(6):391–404.
- [88] Johansson T. Biomass equations for determining fractions of common and grey alders growing on abandoned farmland and some practical implications. Biomass Bioenerg 2000;18(2):147–59.
- [89] Johansson T. Sprouting ability and biomass production of downy and silver birch stumps of different diameters. Biomass Bioenerg 2008;32(10):944–51.
- [90] Jones EW. Acer campestre L. J Ecol 1945;32(2):239-52.
- [91] Hölscher D, Schade E, Leuschner C. Effects of coppicing in temperate deciduous forests on ecosystem nutrient pools and soil fertility. Basic Appl Ecol 2001;2(2):155–64.
- [92] Hytönen J, Issakainen J. Effect of repeated harvesting on biomass production and sprouting of Betula pubescens. Biomass Bioenerg 2001;20(4):237–45.
- [93] Tiefenbacher H. Short rotation forestry in Austria. Bioresour Technol 1991;35(1):33–40.

- [94] Uri V, Lõhmus K, Kiviste A, Aosaar J. The dynamics of biomass production in relation to foliar and root traits in a grey alder (Alnus incana (L.) Moench) plantation on abandoned agricultural land. Forestry 2009;82(1):61–74.
- [95] Boehmel C, Lewandowski I, Claupein W. Comparing annual and perennial energy cropping systems with different management intensities. Agr Syst 2008;96(1–3):224–36.
- [96] Sheridan JM, Lowrance R, Bosch DD. Management effects on runoff and sediment transport in riparian forest buffers. Trans ASAE 1998;42(1):55–64.
- [97] Natori Y, Chenoweth R. Differences in rural landscape perceptions and preferences between farmers and naturalists. J Environ Psychol 2008;28(3):250–67.
- [98] Soini K, Aakkula J. Framing the biodiversity of agricultural landscape: the essence of local conceptions and constructions. Land Use Pol 2007;24(2):311–21.
- [99] Kristensen LS, Thenail C, Kristensen SP. Landscape changes in agrarian landscapes in the 1990s: the interaction between farmers and the farmed landscape. A case study from Jutland, Denmark. J Environ Manage 2004; 71(3):231–44.
- [100] Macgregor CJ, Warren CR. Adopting sustainable farm management practices within a Nitrate Vulnerable Zone in Scotland: the view from the farm. Agr Ecosyst Environ 2006; 113(1-4):108-19.
- [101] Posthumus H, Hewett CJM, Morris J, Quinn PF. Agricultural land use and flood risk management: engaging with stakeholders in North Yorkshire. Agr Water Manage 2008; 95(7):787–98.
- [102] Paulrud S, Laitila T. Farmers' attitudes about growing energy crops: a choice experiment approach. Biomass Bioenerg 2010;34(12):1770–9.
- [103] Burton RJF. Seeing through the 'Good Farmer's' eyes: towards developing an understanding of the social symbolic value of 'productivist' behavior. Sociol Ruralis 2004;44(2):195–215.
- [104] Battershill MRJ, Gilg AW. Socio-economic constraints and environmentally friendly farming in the southwest of England. J Rural Stud 1997;13(2):213–28.
- [105] Valdivia C, Poulos C. Factors affecting farm operators' interest in incorporating riparian buffers and forest farming practices in northeast and southeast Missouri. Agroforest Syst 2009;75(1):61–71.
- [106] Brodt S, Klonsky K, Jackson L, Brush SB, Smukler S. Factors affecting adoption of hedgerows and other biodiversityenhancing features on farms in California, USA. Agroforest Syst 2009;76(1):195–206.
- [107] Sattler C, Nagel UJ. Factors affecting farmers' acceptance of conservation measures – a case study from north-eastern Germany. Land Use Pol 2010;27(1):70–7.
- [108] Stobbelaar DJ, Groot JCJ, Bishop C, Hall J, Pretty J. Internalization of agri-environmental policies and the role of institutions. J Environ Manage 2009;90(2):175–84.
- [109] Burton RJF, Kuczera C, Schwarz G. Exploring farmers' cultural resistance to voluntary agri-environmental schemes. Sociol Ruralis 2008;48(1):16–37.
- [110] Dalgaard T, Halberg N, Porter JR. A model for fossil energy use in Danish agriculture used to compare organic and conventional farming. Agr Ecosyst Environ 2001;87(1): 51–65.
- [111] Videncentret for Landbrug. Håndbog til driftsplanlægning 2011 [Production planning manual 2011]. Aarhus, DK: Videncentret for Landbrug, Landbrugsforlaget; 2011 [in Danish].
- [112] Jørgensen U, Sørensen P, Adamsen AP, Kristensen IT. Energi fra biomasse – ressourcer og teknologier vurderet i et regionalt perspektiv [Energy from biomass – resources and technologies appraised from a regional perspective]. In: DJF

Markbrug, vol. 134. Aarhus, DK: Aarhus University, Faculty of Agricultural Sciences; 2008 Jan. 74 pp. [in Danish].

- [113] Christersson L. Wood production potential in poplar plantations in Sweden. Biomass Bioenerg 2010;34(9): 1289–99.
- [114] Fortier J, Gagnon D, Truax B, Lambert F. Biomass and volume yield after 6 years in multiclonal hybrid poplar riparian buffer strips. Biomass Bioenerg 2010;34(7):1028–40.
- [115] Geyer WA. Biomass yield potential of short-rotation hardwoods in the Great Plains. Biomass 1989;20(3–4):167–75.
- [116] Gruenewald H, Brandt BKV, Schneider U, Bens O, Kendzia G, Hüttl RF. Agroforestry systems for the production of woody biomass for energy transformation purposes. Ecol Eng 2007; 29(4):319–28.
- [117] Jonas A, Haneder H, Furtner K, editors. Energie aus Holz [Energy from wood]. 9th ed. St. Pölten: Landwirtschaftskammer Niederösterreich; 2005 [in German].
- [118] Laureysens I, Pellis A, Willems J, Ceulemans R. Growth and production of a short rotation coppice culture of poplar. III. Second rotation results. Biomass Bioenerg 2005;29(1):10–21.

- [119] Lewis T, Schuster K, Reiterer D. Bewirtschaftung von Kurzumtriebsflächen [Management of short-rotation areas]. 1st ed. Wien: FHP Kooperationsplattform Forst Holz Papier; 2007 [in German].
- [120] Styles D, Thorne F, Jones MB. Energy crops in Ireland: an economic comparison of willow and Miscanthus production with conventional farming systems. Biomass Bioenerg 2008;32(5):407–21.
- [121] Telenius BF. Stand growth of deciduous pioneer tree species on fertile agricultural land in southern Sweden. Biomass Bioenerg 1999;16(1):13–23.
- [122] Vande Walle I, Van Camp N, Van de Casteele L, Verheyen K, Lemeur R. Short-rotation forestry of birch, maple, poplar and willow in Flanders (Belgium) I – biomass production after 4 years of tree growth. Biomass Bioenerg 2007;31(5): 267–75.
- [123] Wiedmer E, Senn-Irlet B. Biomass and primary productivity of an Alnus viridis stand – a case study from the Schächental valley, Switzerland. Bot Helv 2006;116(1): 55–64.