

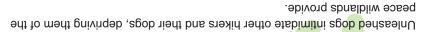
Trails Trails											
Number	Length (miles)	Map Grid	Activities	Comments	Number	Length (miles)	Map Grid	Activities	Comments		
33 - Thumb Butte	1.75	C5	KK	Very popular, well maintained trail. Great views from the top. HIKING ONLY!	323 - Butte Connection	0.6	D5		Views and connects Trails 326 and 321.		
314 - Thumb Butte Spur	0.5	D5	KK	Creates a loop trail when used with Trails 33 and 326.	326 - Thumb Butte Connector	2.0	B5 E4		Creates a hiking loop trail when using Trails 33 and 314. Accessible to horses from Trail 367.		
315 - Watertower	0.7	В6		Very moderate trail. Connects to Trail 317. Southern end closed to horses.	327 - Pott's Creek	0.5	F3 F5		Part of a 45-mile trail that encircles the city of Prescott.		
316 - Pine Lakes	1.4	A5	旅廊	After a short climb, descends into Willow Creek riparian area. Southern end closed to horses.	332 - Javelina	3.6	ВЗ	旅旅	Part of a 45-mile trail that encircles the city of Prescott.		
317 - Ridgetop	0.6	A6	旅旅	Climbs to a ridge with good views. East end goes into a subdivision.	367 - Miller Creek	0.7	C4		Parallels Thumb Butte Road along Miller Creek.		
318 - West	1.4	C3 A5	旅廊	At the western trailhead, horses may access this trail.	386 - Pine Lake Connector	0.3	В6		An easy, short trail. Provides a loop when used with Trails 315 and 316.		
321 - Butte Creek	1.5	E6 F4		Can be accessed from a city trail in Strickland Park.	387 - Rio Vista	0.7	F5		Can be accessed from a city trail.		
322 - Circle Connection	0.5	F4	旅廊	Part of a 45-mile trail that encircles the city of Prescott.	392 - Garden Grove	1.5	C3 E4	旅廊	Part of a 45-mile trail that encircles the city of Prescott.		






influences of the area. the natural landscape and human signs present information about Butte. Along the way, interpretive vistas from the shoulders of Thumb hike that takes you to beautiful hikers only—offers a rewarding Thumb Butte Loop Trail No. 33—for the road to the south, the popular trails to the north and south. Across enjoy short loop trails or longer hikers and bicyclists can

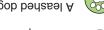
> the picnic area . . . Adjacent to



Unleashed dogs harass, injure, and sometimes kill wildlife.



A leashed dog's keen senses can enhance your awareness of nearby wildlife or favorite public lands.



Unleashed dogs increase the probability of dogs being banned from your Failure to leash your dog may result in a fine.



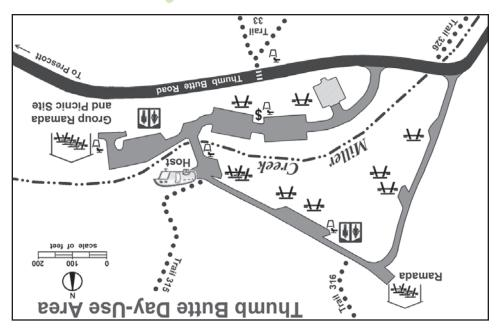
porcupines, mountain lions, snakes, and sick, injured, or rabid animals. Leashes protect dogs from becoming lost and from wildland hazards such as





Need a Few Good Reasons to Leash Your Dog?





* All but 3 sites are accessible

Day-Use Area and Facilities Number Reservation									
Facilities and Activities	рәрәәи	of Tables	Язте						
	οN	6	* sətiS əinəi9 laubivibnl						
HI (I) HI (I) A	οN	3	Small Ramada Picnic Site						
	89Y (1778-1)	12	Group Ramada and Picnic Site						

boundary. times within the Thumb Butte Recreation Area Discharging any weapon is prohibited at all

Target Shooting and Hunting

closure area. area for specific dates and locations of the local notices throughout the Thumb Butte Please check our Web page and posted falcon nesting. Trail 33 is open all year. winter and spring to allow for undisturbed area are closed to rock climbing each the Thumb Butte cliff face and surrounding To protect nesting peregrine falcons,



- Horses are not permitted in the day-use area.
 - There are no RV sanitary dump stations. for current hours.
- varies with the seasons. Check our Web site Opening and closing of the day-use area
- any refuse brought in from private property is Trash receptacles are available. Dumping of
 - times. Please clean up after your pet.
- Pets are welcome but must be leashed at all
 - All picnic sites have tables and grills. Day-Use Area Notes

Welcome . . . to the Thumb Butte Area

The Thumb Butte area is one of the most popular destinations on the Prescott National Forest. Mild weather, cool ponderosa pine forest, a comfortable picnic area, and a variety of trails that offer hikers, horseback riders, and mountain bikers many routes to explore.

Group Picnic Site

The Thumb Butte group picnic area is open all year. It is available for an additional fee by reservation only. Reservations can be made by calling 1-877-444-6777 or visiting www.recreation.gov

Thumb Butte Trail No. 33

Thumb Butte Trail is open to hikers only. The trail is almost 2 miles long and is moderately difficult. Allow yourself about 1.5 hours to hike the entire trail. A short spur trail near the crest offers a good viewpoint of the Prescott area. The steep side of the trail (the east side) and a few other places are paved in order to minimize soil erosion that was damaging the trail.



Over 122,000 people live less than an hour's drive of the Thumb Butte area. Private property in the tri-city area can be seen from many of the trails. Please be extra careful while visiting this wildland-urban interface area so others can enjoy the forest too.





Your recreation fees produced this brochure. Thank you very much for your support!

For More Information, Contact . . .

Prescott National Forest 344 S. Cortez Street Prescott. AZ 86303 Phone: (928) 443-8000 Fax: (928) 443-8008



Or visit . . .

www.fs.fed.us/r3/prescott/

The U.S. Department of Agriculture (USDA) prohibits discrimination in all its programs and activities on the basis of race, color, national origin, age, disability, and where applicable, sex, marital status, familial status, parental status, religion, sexual orientation, genetic information, political beliefs, reprisal, or because all or part of an individual's income is derived from any public assistance program. (Not all prohibited bases apply to all programs.) Persons with disabilities who require alternative means for communication of program information (Braille, large print, audiotape, etc.) should contact USDA's TARGET Center at (202) 720-2600 (voice and TTY). To file a complaint of discrimination, write to USDA, Director, Office of Civil Rights, 1400 Independence Avenue, SW, Washington, DC 20250-9410 or call (800) 795-3272 (voice) or (202) 720-6382 (TTY). USDA is an equal opportunity provider and employer

Printed on recycled paper • September 2008





United States Department of Agriculture

Forest Service

Southwestern Region

RG-R3-09-6

Thumb Butte Area

Bradshaw Ranger District **Prescott National Forest**

