



**United States Department of Agriculture**

Forest Service

Rocky Mountain Region

# **Shoshone National Forest Travel Management Plan**

## **Environmental Assessment**

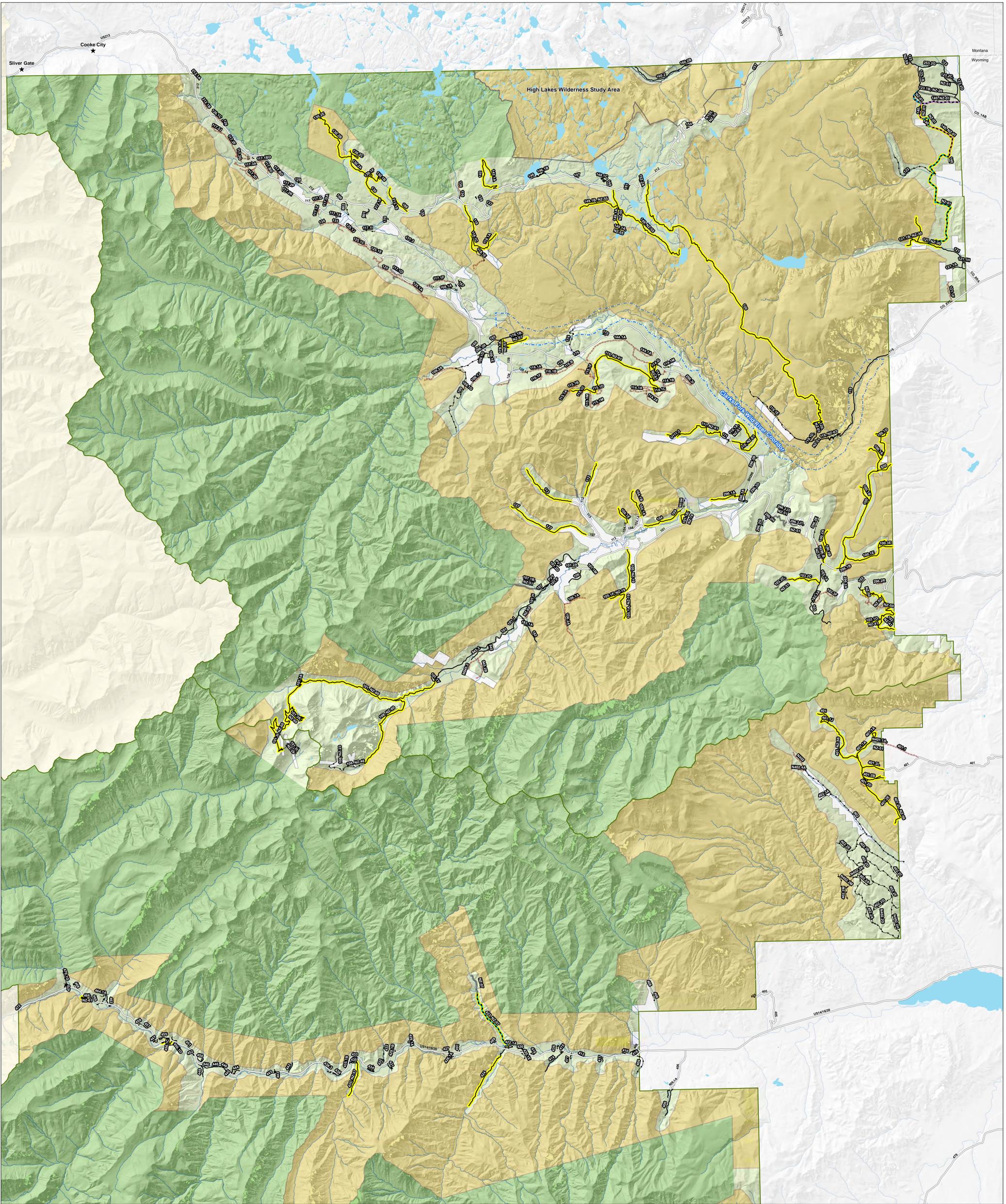


### **Appendix A: Alternative Maps**



This Page Intentionally Left Blank

---

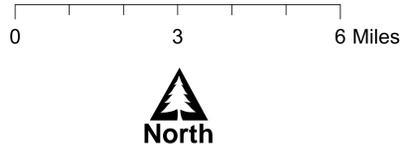


**Shoshone National Forest**  
**Clarks Fork and Wapiti**  
**Ranger Districts**  
**Travel Management**  
**SubPart B**  
**Alternative 4**  
**Changes to Motorized Travel**

- NFSR Open to Highway Legal Vehicles
- NFSR Open to Administrative Use Only
- NFSR Closed to All Vehicles
- NFSR Decommissioned
- NFST Open to All Vehicles
- NFST Open to 64 inches or Less
- NFST Open to 50 inches or Less
- NFST Open to Motorcycles
- NFST Decommissioned
- Seasonal Restricted Route
- Other Public Roads
- Non Forest Service Lands
- Clarks Fork Wild River Boundary
- Shoshone NF Lands
- RARE II / Roadless
- Wilderness

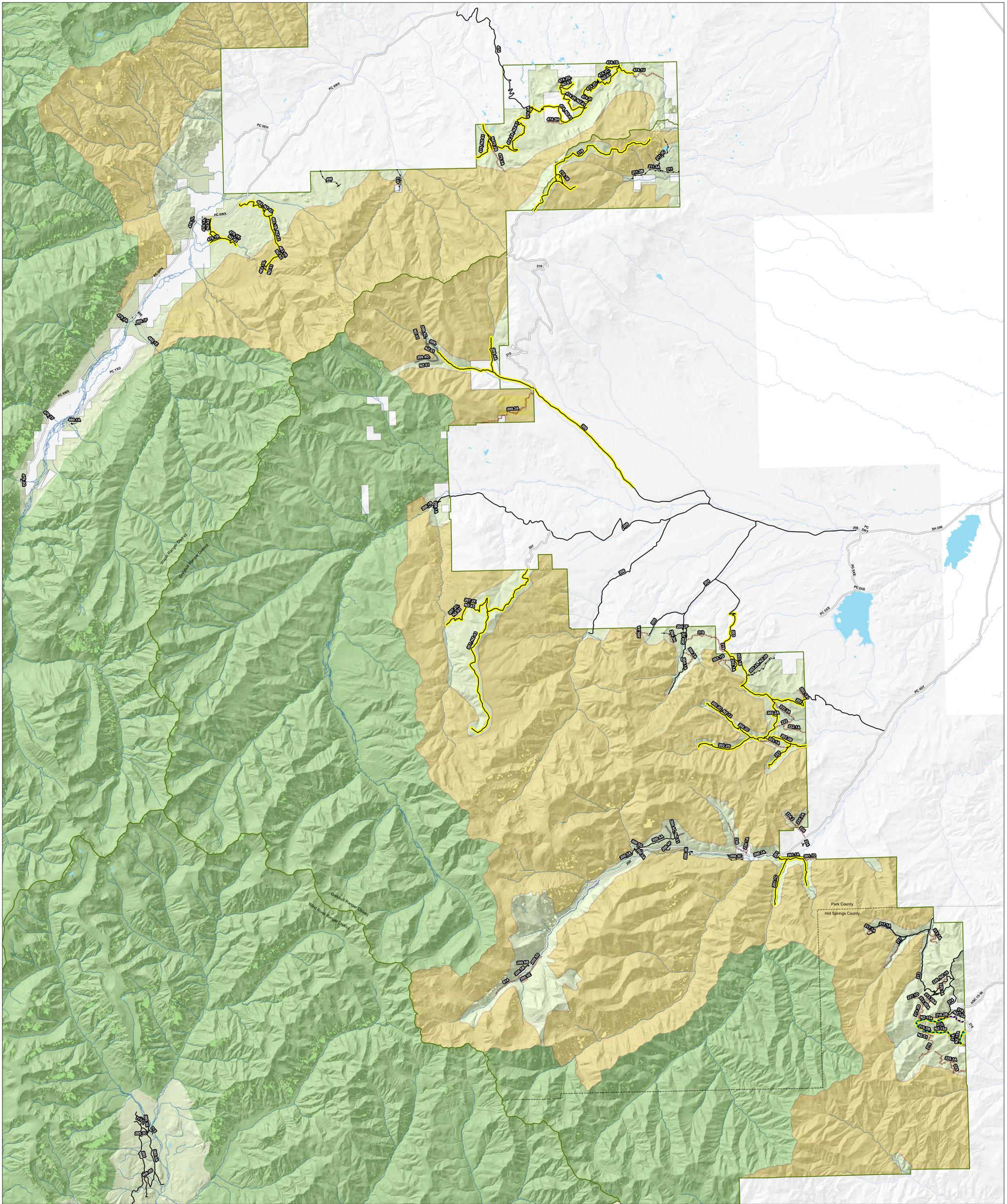
NFSR – National Forest System Road that is defined as a forest road other than a road which has been authorized by a legally documented right-of-way held by a State, county or other local public road authority.  
 NFST – National Forest System Trail that is defined as a forest trail that is under the jurisdiction of the Forest Service and, in the context of the Travel Management Planning project, allows for use by wheeled motorized vehicles.

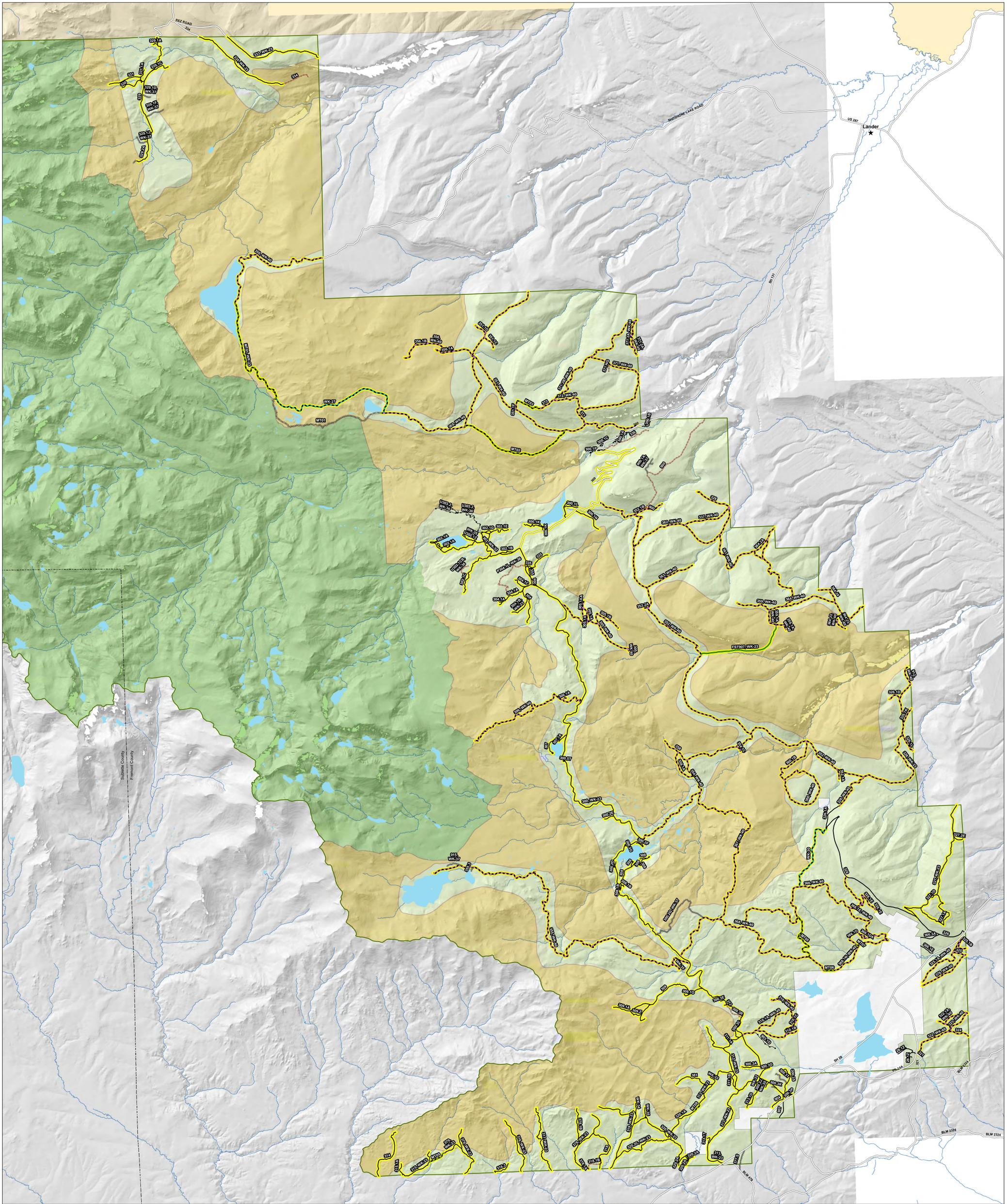
July 23, 2021  
 ko



The USDA Forest Service makes no warranty, expressed or implied, as to the accuracy, reliability, or completeness of the geospatial data displayed on this map. The original data, compiled to meet project objectives, was current at the time of analysis and may come from various sources. Lands, roads and trails within the boundaries of the National Forest may be subject to restrictions on motor vehicle use. Obtain a Motor Vehicle Use Map, or inquire at the local Forest Service Office for current motor vehicle access information. This map is for planning purposes only.








**Shoshone National Forest**  
**Washakie Ranger District**  
**Travel Management**  
**SubPart B**  
**Alternative 4**  
**Changes to Motorized Travel**

- NFSR Open to Highway Legal Vehicles
- NFSR Open to Administrative Use Only
- NFSR Closed to All Vehicles
- NFSR Decommissioned
- NFSR Open to All Vehicles
- NFST Open to 64 inches or Less
- NFST Open to 50 inches or Less
- NFST Open to Motorcycles
- NFST Decommissioned
- Seasonal Restricted Route
- Other Public Roads
- Non Forest Service Lands
- Clarks Fork Wild River Boundary
- Shoshone NF Lands
- RARE II / Roadless
- Wilderness



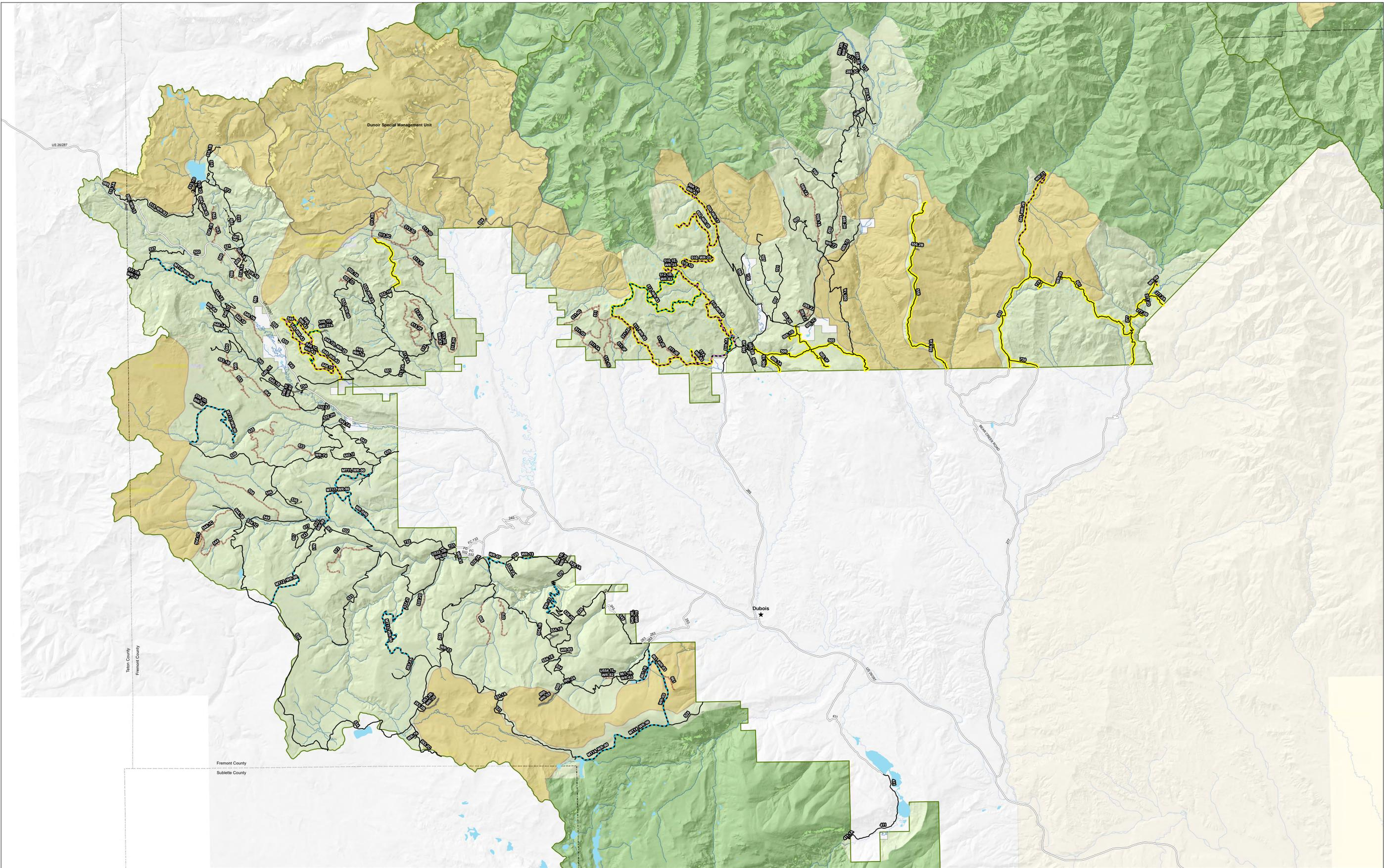
NFSR – National Forest System Road that is defined as a forest road other than a road which has been authorized by a legally documented right-of-way held by a State, county or other local public road authority.  
 NFST – National Forest System Trail that is defined as a forest trail that is under the jurisdiction of the Forest Service and, in the context of the Travel Management Planning project, allows for use by wheeled motorized vehicles.

July 23, 2021  
 ko

The USDA Forest Service makes no warranty, expressed or implied, as to the accuracy, reliability, or completeness of the geospatial data displayed on this map. The original data, compiled to meet project objectives, was current at the time of analysis and may come from various sources. Lands, roads and trails within the boundaries of the National Forest may be subject to restrictions on motor vehicle use. Obtain a Motor Vehicle Use Map, or inquire at the local Forest Service Office for current motor vehicle access information. This map is for planning purposes only.

**Locator Map**





**Shoshone National Forest**  
**Wind River Ranger District**  
**Travel Management**  
**SubPart B**  
**Alternative 4**  
**Changes to Motorized Travel**

- |                                      |                                |                                 |
|--------------------------------------|--------------------------------|---------------------------------|
| NFSR Open to Highway Legal Vehicles  | NFST Open to 64 inches or Less | Other Public Roads              |
| NFSR Open to Administrative Use Only | NFST Open to 50 inches or Less | Non Forest Service Lands        |
| NFSR Closed to All Vehicles          | NFST Open to Motorcycles       | Clarks Fork Wild River Boundary |
| NFSR Decommissioned                  | NFST Decommissioned            | Shoshone NF Lands               |
| NFST Open to All Vehicles            | Seasonal Restricted Route      | RARE II / Roadless              |
|                                      |                                | Wilderness                      |

NFSR – National Forest System Road that is defined as a forest road other than a road which has been authorized by a legally documented right-of-way held by a State, county or other local public road authority.

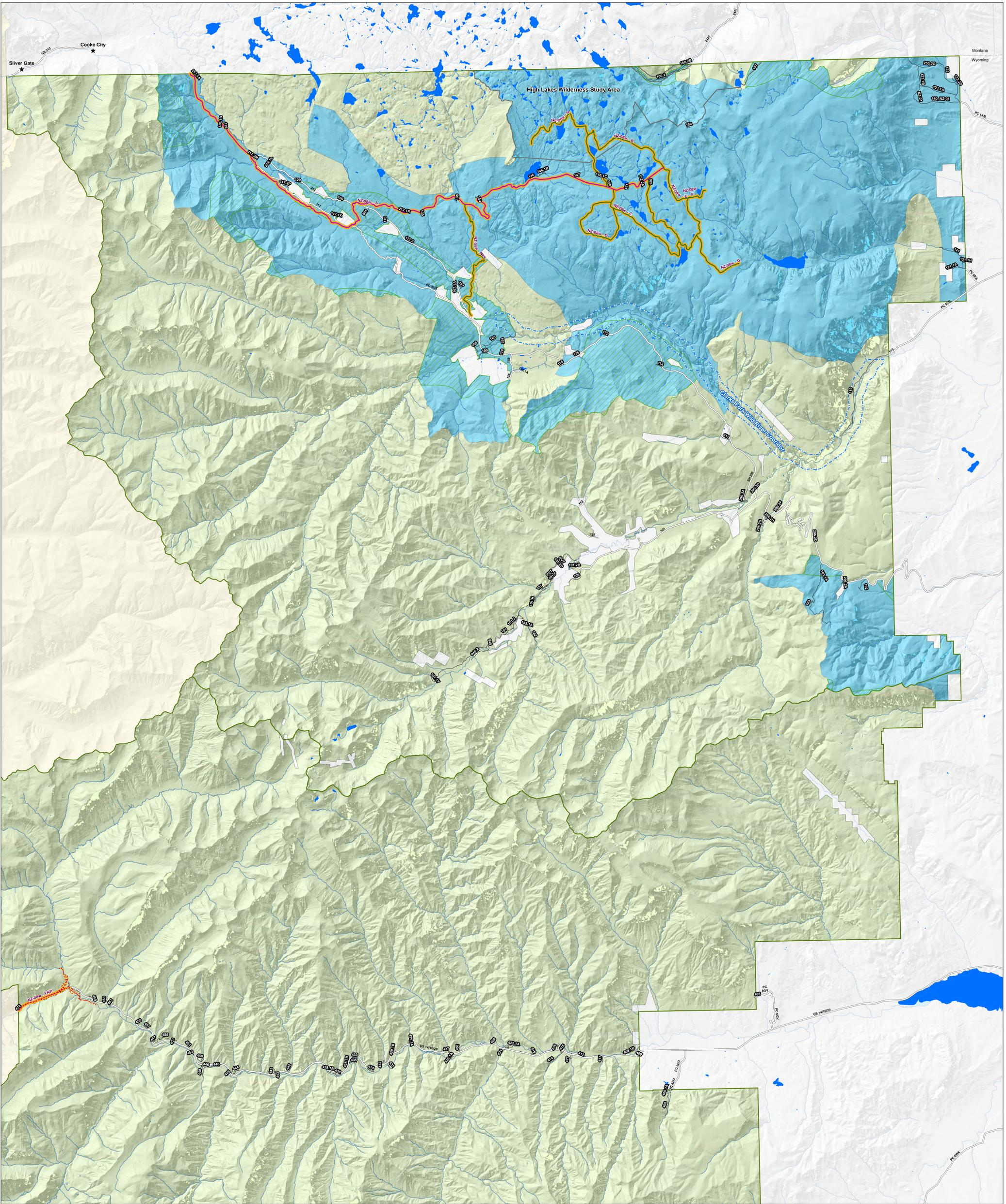
NFST – National Forest System Trail that is defined as a forest trail that is under the jurisdiction of the Forest Service and, in the context of the Travel Management Planning project, allows for use by wheeled motorized vehicles.

0 3 6 Miles



The USDA Forest Service makes no warranty, expressed or implied, as to the accuracy, reliability, or completeness of the geospatial data displayed on this map. The original data, compiled to meet project objectives, was current at the time of analysis and may come from various sources. Lands, roads and trails within the boundaries of the National Forest may be subject to restrictions on motor vehicle use. Obtain a Motor Vehicle Use Map, or inquire at the local Forest Service Office for current motor vehicle access information. This map is for planning purposes only.

October 13, 2021  
ko



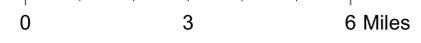
**Shoshone National Forest**  
**Clarks Fork and Wapiti**  
**Ranger Districts**  
**Travel Management**  
**SubPart C**  
**Alternative 4**  
**Changes to Motorized Travel**

- Groomed Class 1 OSV Trail
- Ungroomed Class 1 OSV Trail
- Class 2 OSV Trail
- Proposed Motorized Area Closure
- Trails, Cross Country Ski
- SummerMaster072121 - Alt 4
- Open Other Public Road in Winter
- Crucial Winter Range Exemption Areas
- Winter Over Snow Motor Use Allowed
- Non Forest Service Lands
- Clarks Fork Wild River Boundary
- Shoshone NF Lands

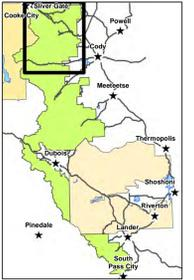
OSV - Over-snow vehicle that is defined as a motor vehicle that is designed for use over snow and that runs on a track or tracks and/or a ski or skis, while in use over snow.  
 NFSR - National Forest System Road that is defined as a forest road other than a road which has been authorized by a legally documented right-of-way held by a State, county or other local public road authority.  
 NFST - National Forest System Trail that is defined as a forest trail that is under the jurisdiction of the Forest Service and, in the context of the Travel Management Planning project, allows for use by wheeled motorized vehicles.

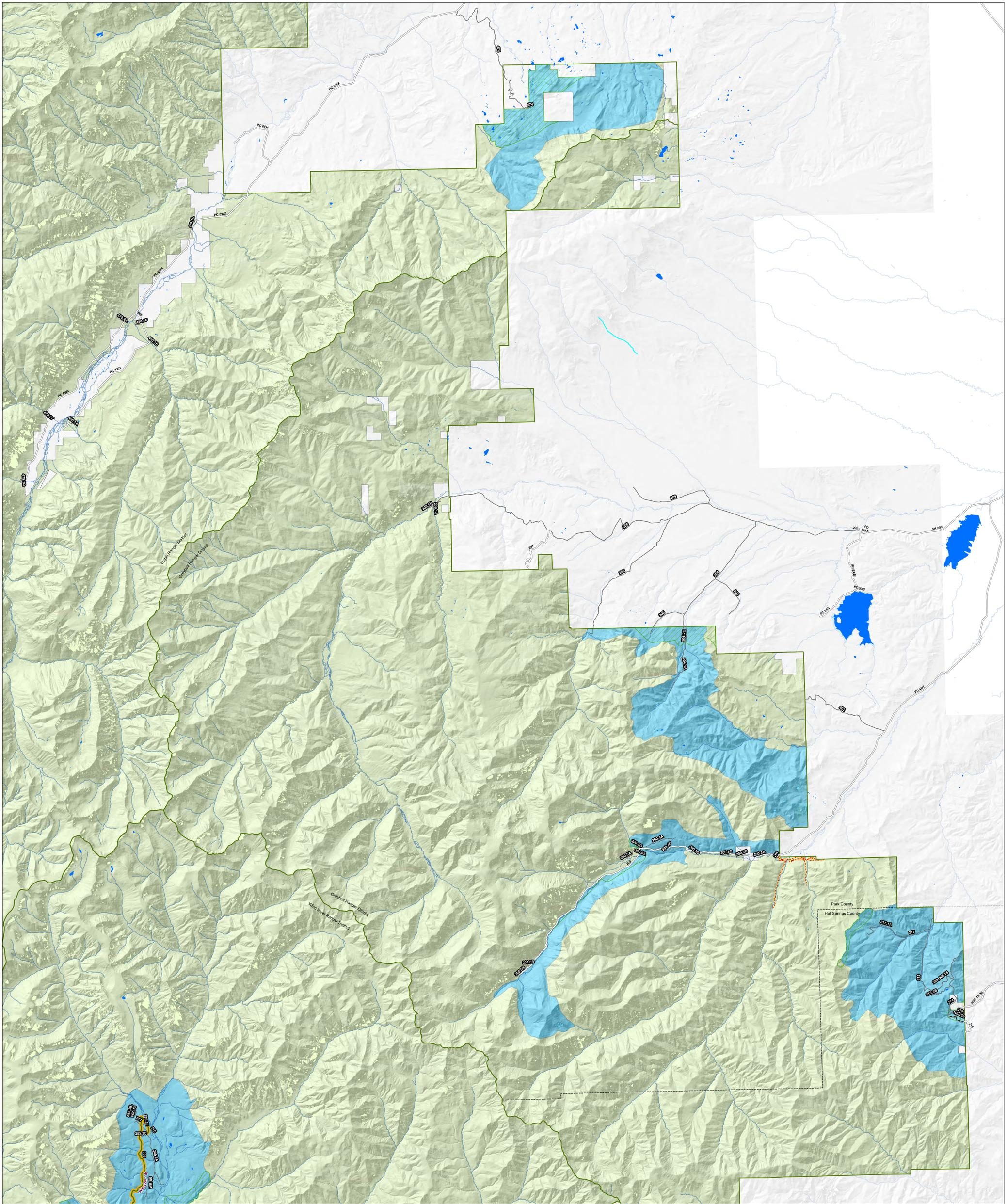
July 23, 2021  
 ko

The USDA Forest Service makes no warranty, expressed or implied, as to the accuracy, reliability, or completeness of the geospatial data displayed on this map. The original data, compiled to meet project objectives, was current at the time of analysis and may come from various sources. Lands, roads and trails within the boundaries of the National Forest may be subject to restrictions on motor vehicle use. Obtain a Motor Vehicle Use Map, or inquire at the local Forest Service Office for current motor vehicle access information. This map is for planning purposes only.



**Locator Map**





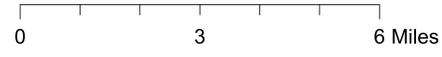
**Shoshone National Forest**  
**Wapiti and Greybull**  
**Ranger Districts**  
**Travel Management**  
**SubPart C**  
**Alternative 4**  
**Changes to Motorized Travel**

- Groomed Class 1 OSV Trail
- Ungroomed Class 1 OSV Trail
- Class 2 OSV Trail
- Proposed Motorized Area Closure
- Trails, Cross Country Ski
- NFSR Open to Highway Legal Vehicles in Winter
- NFST Open in Winter
- Open Other Public Road in Winter
- Crucial Winter Range Exemption Areas
- Winter Over Snow Motor Use Allowed
- Non Forest Service Lands
- Clarks Fork Wild River Boundary
- Shoshone NF Lands

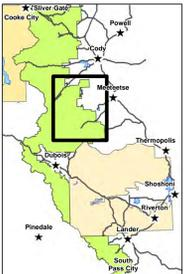
OSV - Over-snow vehicle that is defined as a motor vehicle that is designed for use over snow and that runs on a track or tracks and/or a ski or skis, while in use over snow.  
 NFSR - National Forest System Road that is defined as a forest road other than a road which has been authorized by a legally documented right-of-way held by a State, county or other local public road authority.  
 NFST - National Forest System Trail that is defined as a forest trail that is under the jurisdiction of the Forest Service and, in the context of the Travel Management Planning project, allows for use by wheeled motorized vehicles.

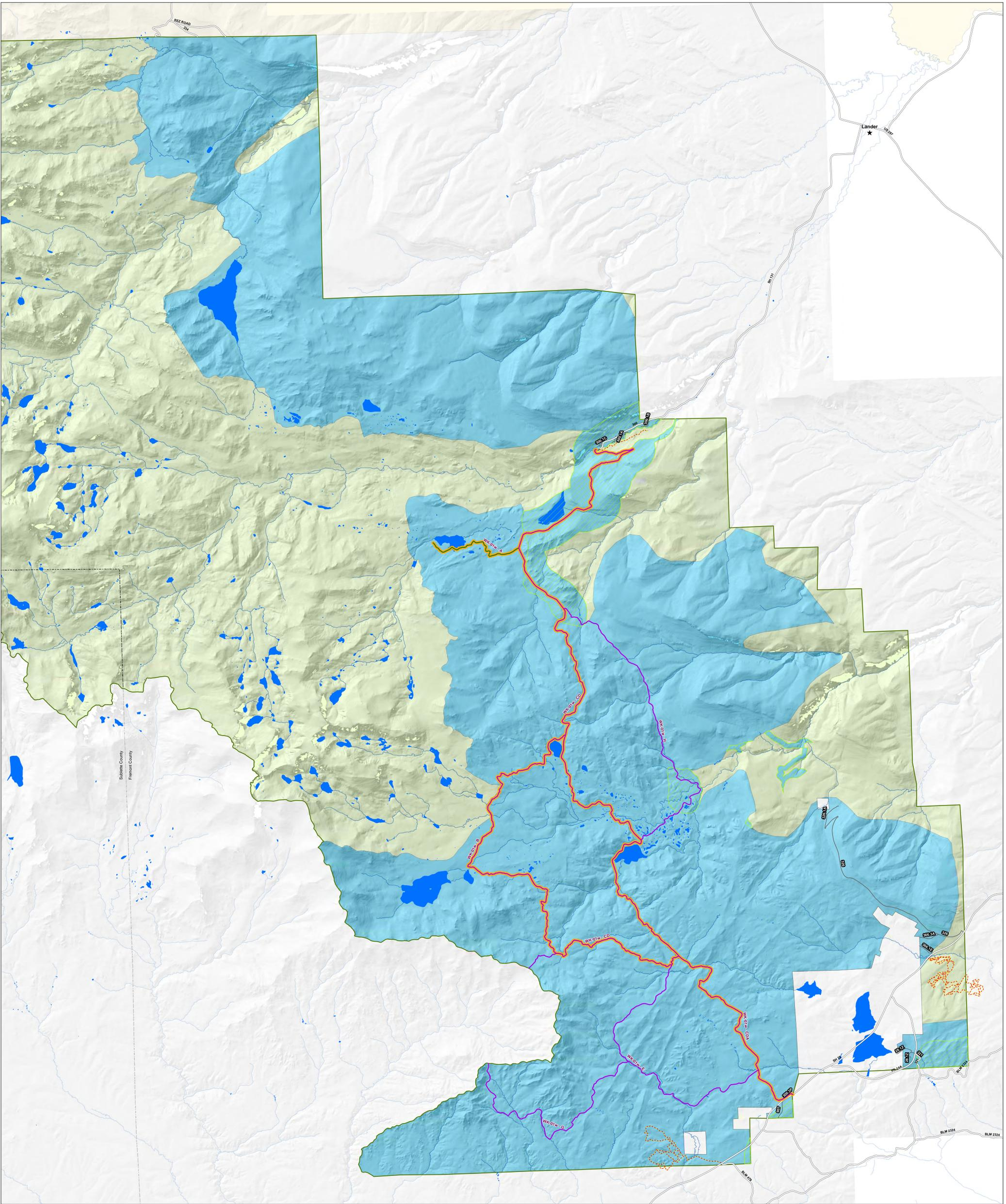
July 23, 2021  
 ko

The USDA Forest Service makes no warranty, expressed or implied, as to the accuracy, reliability, or completeness of the geospatial data displayed on this map. The original data, compiled to meet project objectives, was current at the time of analysis and may come from various sources. Lands, roads and trails within the boundaries of the National Forest may be subject to restrictions on motor vehicle use. Obtain a Motor Vehicle Use Map, or inquire at the local Forest Service Office for current motor vehicle access information. This map is for planning purposes only.



**Locator Map**





**Shoshone National Forest**  
**Washakie Ranger District**  
**Travel Management**  
**SubPart C**  
**Alternative 4**

**Changes to Motorized Travel**

- |   |                                      |
|---|--------------------------------------|
| Groomed Class 1 OSV Trail                     | Open Other Public Road in Winter     |
| Ungroomed Class 1 OSV Trail                   | Crucial Winter Range Exemption Areas |
| Class 2 OSV Trail                             | Winter Over Snow Motor Use Allowed   |
| Proposed Motorized Area Closure               | Non Forest Service Lands             |
| Cross Country Ski Trails                      | Clarks Fork Wild River               |
| NFSR Open to Highway Legal Vehicles in Winter | Shoshone NF Lands                    |
| NFST Open in Winter                           |                                      |

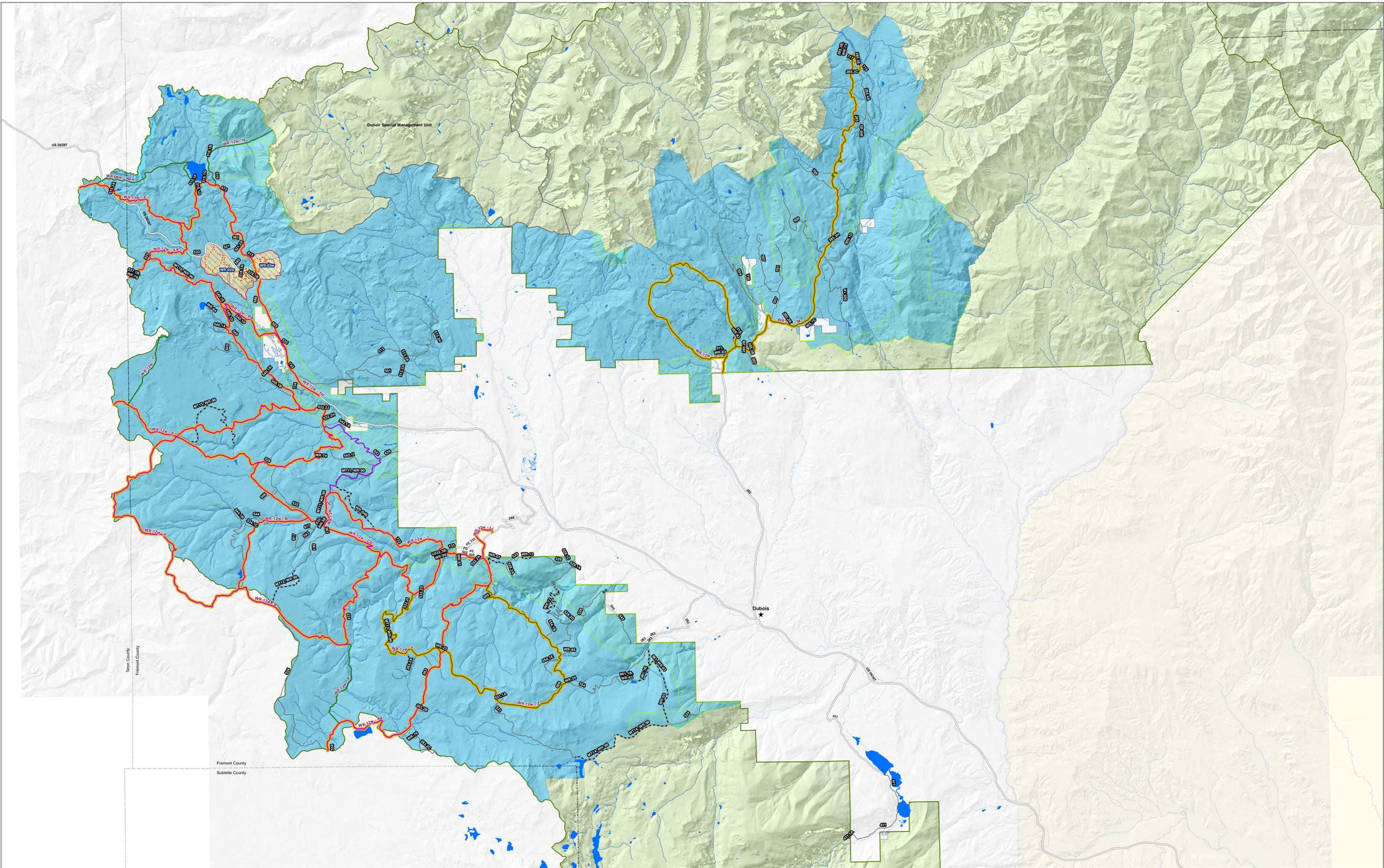
0 2 4 Miles



**Locator Map**



The USDA Forest Service makes no warranty, expressed or implied, as to the accuracy, reliability, or completeness of the geospatial data displayed on this map. The original data, compiled to meet project objectives, was current at the time of analysis and may come from various sources. Lands, roads and trails within the boundaries of the National Forest may be subject to restrictions on motor vehicle use. Obtain a Motor Vehicle Use Map, or inquire at the local Forest Service Office for current motor vehicle access information. This map is for planning purposes only.

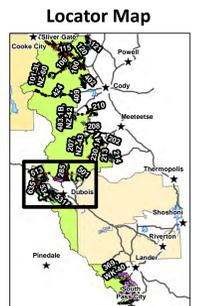


**Shoshone National Forest**  
**Wind River Ranger District**  
**Travel Management**  
**SubPart C**  
**Alternative 4**  
**Changes to Motorized Travel**

- Groomed Class 1 OSV Trail
- Ungroomed Class 1 OSV Trail
- Class 2 OSV Trail
- Proposed Motorized Area Closure
- Trails, Cross Country Ski
- NFSR Open to Highway Legal Vehicles in Winter
- NFST Open in Winter
- Open Other Public Road in Winter
- Crucial Winter Range Exemption Areas
- Winter Over Snow Motor Use Allowed
- Non Forest Service Lands
- Clarks Fork Wild River Boundary
- Shoshone NF Lands

OSV - Over-snow vehicle that is defined as a motor vehicle that is designed for use over snow and that runs on a track or tracks and/or a ski or skis, while in use over snow.  
 NFSR - National Forest System Road that is defined as a forest road other than a road which has been authorized by a legally documented right-of-way held by a State, county or other local public road authority.  
 NFST - National Forest System Trail that is defined as a forest trail that is under the jurisdiction of the Forest Service and, in the context of the Travel Management Planning project, allows for use by wheeled motorized vehicles.

0 3 6 Miles



The USDA Forest Service makes no warranty, expressed or implied, as to the accuracy, reliability, or completeness of the geospatial data displayed on this map. The original data, compiled to meet project objectives, was current at the time of analysis and may come from various sources. Lands, roads and trails within the boundaries of the National Forest may be subject to restrictions on motor vehicle use. Obtain a Motor Vehicle Use Map, or inquire at the local Forest Service Office for current motor vehicle access information. This map is for planning purposes only.