
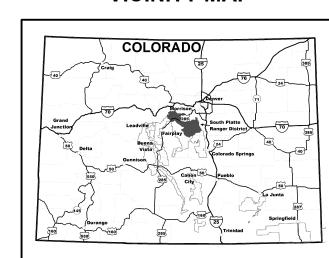


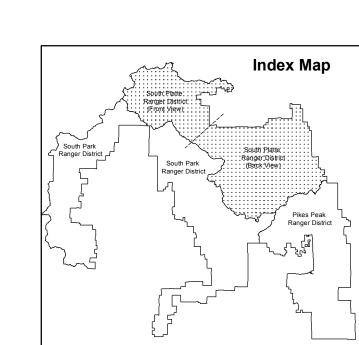
America's Great Outdoors



Ranger District South Platte Pike National Forest Travel Map Motor Vehicle

### **VICINITY MAP**





# **INFORMATION SOURCES**

South Platte Ranger District 30403 Kings Valley DR. STE. 2-115 Conifer, CO 80433 (303) 275-5610

Forest Supervisor Pike and San Isabel National Forests Cimarron and Comanche National Grasslands 2840 Kachina Drive Pueblo, CO 81008

In case of emergency: Dial 911 South Platte Ranger District Website: http://www.fs.usda.gov/goto/psicc/sopl

(719) 553-1400



vehicles" does not supersede State traffic law.

### PURPOSE AND CONTENTS **OF THIS MAP**

The designations shown on this motor vehicle travel map (MVTM) were made by the responsible official pursuant to 36 CFR 212.51; are effective as of the date on the front cover of this MVTM; and will remain in effect until superseded by the next year's MVTM.

It is the responsibility of the user to acquire the current

travel information. This MVTM is not the official Motor Vehicle Use Map (MVUM), yet it shows the National Forest System roads, National Forest System trails, and the areas on National Forest System lands in the South Platte Ranger District that are designated for motor vehicle use pursuant to 36 CFR 212.51. This MVTM also identifies the vehicle classes allowed on each route and in each area; and any seasonal restrictions that apply on those routes and in those areas. In addition to showing everything that is on the MVUM, this MVTM also shows BLM lands and State lands outside the forest boundary, plus other information to help navigate on the forest. Designation of a road, trail, or area for motor vehicle use by a particular class of vehicle under 36 CFR 212.51 should not be interpreted as encouraging or inviting use, or implying that the road, trail or area is passable, actively maintained, or safe for travel. Motor vehicle designations include parking along designated routes and at facilities associated with designated routes when it is safe to do so and when not causing damage to National Forest System resources. Seasonal weather conditions and natural events may render designated roads and trails impassable for extended periods. Designated areas may contain dangerous or impassable terrain. Many designated roads and trails may be passable only by highclearance vehicles or four-wheel drive vehicles. Maintenance of designated roads and trails will depend on available resources, and many may receive little

This motor vehicle travel map identifies those roads, trails, and areas designated for motor vehicle use under 36 CFR 212.51 for the purpose of enforcing the prohibition at 36 CFR 261.13. This is a limited purpose. The other public roads are shown for information and navigation purposes only and are not subject to designation under the Forest Service travel management regulation. These designations apply only to National Forest

#### System roads, National Forest System trails, and areas on National Forest System lands



==== Trails open to All Vehicles ---- Trails Open to Vehicles 50" or Less in Width ····· Trails Open to Motorcyles Only

Seasonal Designation (SeeTable) Interstate Highways, US, State, County & Other Public Roads Interstate Route Number

U.S. Highway Route Number State Highway Route Number

Short Route Identifier (See Short Route Table)

Major Streams Mountain Peaks FS Campground Picnic Area

Motorized Trailhead Cities, Towns Forest and District Boundary

> National Forest System Lands Non-National Forest System Lands within the National Forest

Wilderness Areas County Boundary Township and Range Lines Section Lines

State Wildlife Areas (SWA) State Lands

BLM Lands 1:70,000

It is prohibited to possess or operate a motor vehicle on National Forest System lands on the South Platte Ranger District other than in accordance with these designations (36 CFR <u> 261.13)</u>

**PROHIBITIONS** 

Violators of 36 CFR 261.13 are subject to a fine of up to \$5,000, imprisonment for up to 6 months, or both (18 U.S.C. 3571(e)). This prohibition applies regardless of the presence or absence of signs.

This map does not display nonmotorized uses, over-snow vehicle uses, or other facilities and attractions on the South Platte Ranger District. Obtain forest visitor information from the local national forest office.

Designated roads, trails and areas may also be subject to temporary, emergency closures. As a visitor, you must comply with signs notifying you of such restrictions. A national forest may issue an order to close a road, trail or area on a temporary basis to protect the life, health, or safety of forest visitors or the natural or cultural resources in these areas. Such temporary and/or emergency closures are consistent with the Travel Management Rule

(36 CFR 212.52(b); 36 CFR 261 subpart B).

The designation "road or trail open to all motor

# In accordance with Federal civil rights law and U.S. Department of Agriculture (USDA) civil rights regulations and policies, the USDA, its Agencies, offices, and employees, and institutions

Michigan'

105°52'30"W North American Datum of 1983 (NAD 83)

Universal Transverse Mercator, zone 13

SWA

Lake

South Park

Ranger District

White River

National Forest

participating in or administering USDA programs are prohibited from discriminating based on race, color, national origin, religion, sex, gender identity (including gender expression), sexual orientation, disability, age, marital status, family/parental status, inclome derived from a public assistance program, political beliefs, or reprisal or retaliation for prior civil rights activity, in any program or activity conducted or funded by USDA (not all bases apply to all programs). Remedies and complaint filing deadlines vary by program or

Persons with disabilities who require alternative means for communication for program information (e.g., Braille, large print, audiotape, American Sign Language, etc.) should contact the responsible Agency or USDA's TARGET Center at (202) 720-2600 (voice and TTY) or contact USDA through the Federal Relay Service at (800) 877-8339. Additionally, program information may be made available in languages other than English.

To file a program discrimination complaint, complete the USDA Program Discrimination Complaint Form, AD-3027, found online at http://www.ascr.usda.gov/complaint\_filing\_ cust.html and at any USDA office or write a letter addressed to USDA and provide in the letter all the information requested in the form. To request a copy of the complaint form, call (866) 632-9992. Submit your completed form or letter to USDA by: (1) mail: U.S. Department of Agrigulture, Office of the Assistant Secretary for Civil Rights, 1400 Independence Avenue, S.W., Washington, D.C.

USDA is an equal opportunity provider, employer,

20250-9410; (2) fax: (202) 690-7442; (3) email:

program.intake@usda.gov.

and lender.

### **OPERATOR RESPONSIBILITIES**

R75W

Operating a motor vehicle on National Forest System roads, National Forest System trails, and in areas on National Forest System lands carries a greater responsibility than operating that vehicle in a city or other developed setting. Not only must you know and follow all applicable traffic laws, you need to show concern for the environment as well as other forest users. The misuse of motor vehicles can lead to the temporary or permanent closure of any designated road, trail, or area. As a motor vehicle operator, you are also subject to State traffic law, including State requirements for licensing, registration, and operation of the vehicle in question.

Motor vehicle use, especially off-highway vehicle use, involves inherent risks that may cause property damage, serious injury, and possibly death to participants. Drive cautiously and anticipate rough surfaces and features, such as snow, mud, vegetation, and water crossings common to remote driving conditions. By your participation, you voluntarily assume full responsibility for these damages, risks, and dangers. Take care at all times to protect yourself and those under your responsibility.

Much of the South Platte Ranger District is remote. Medical assistance may not be readily available. Cellular telephones do not work in many areas of the South Platte Ranger District. Take adequate food, water, first aid supplies, and other equipment appropriate for the conditions and expected weather.

ALWAYS REMEMBER TO RESPECT PRIVATE LAND! PROTECT YOUR PRIVILEGE. STAY ON DESIGNATED ROADS AND TRAILS AND IN DESIGNATED AREAS.

Read and understand this map in its entirety. If you have questions, please contact the South Platte Ranger District for clarification.

As a motor vehicle operator on a National Forest System road, trail, or area, you must comply with this map, as well as all Federal, State, and local laws and regulations. Compliance with these rules is your responsibility.

### **EXPLANATION OF LEGEND ITEMS**

R74W

Roads Open to Highway Legal Vehicles Only:

WHITESIDE PG/ THREEMILE TH

North Twin Cone Peak

GENEVÁ CREEK

GUANELLA PASS

Epaulet Mountain  $\triangle$ 

MOUNT EVANS WILDERNESS

△ Mount Logan

105°37'30"W

Roads open only to motor vehicles licensed under State law for general operation on all public roads.

▲ Mount Blaine

South Park Ranger District

Roads Open to All Vehicles:

Roads open to all motor vehicles, including smaller off highway vehicles that may not be licensed for highway use (not to oversize or overweight vehicles under State traffic law).

Trails Open to All Vehicles: Trails open to all motor vehicles, including both highway legal and nonhighway legal vehicles.

Trails Open to Vehicles 50"or Less in Width:

Trails open only to motor vehicles less than 50 inches in width at the widest point on the vehicle.

Trails Open to Motorcycles Only:

Trails open only to motorcycles. Sidecars are not permitted. Special Vehicle Designation:

#### This symbol indicates the road or trail is open to classes of vehicles other than those listed above. Refer to the Seasonal and Special Vehicle Designations Table for further instructions.

Seasonal Designation:

#### This symbol, used in conjunction with one of the other road or trail symbols, indicates that the route is open only during certain portions of the year. Refer to the Seasonal and Special Vehicle Designations Table for further instructions.

Other Public Roads and Trails:

Interstate Highways, U.S., State, County & Other Public Roads Used to show routes not designated for motorized use by the Forest Service. Part of the reference layers showing

connections to towns and cities outside the forest boundary.

# Short Route Identifier:

This symbol is used for routes that are too short to show a symbol type on the map. The symbol contains the number of the road or trail. Users should refer to the corresponding number in the Short Route Table for

#### SOUTH PLATTE RANGER DISTRICT **BLANKET STATEMENTS FOR TRAVEL MANAGEMENT**

Route Numbers

300.T, 300.U, 348

502, 502.B, 503, 56

300, 300.O, 300.P

300.PA, 300.Q, 300.R, 300.S, 502.2

### Map Revisions

105°30'0"W

LOST CREEK

WILDERNESS

R73W

and closing dates.

**MOUNT EVANS** 

WILDERNESS

CLEAR CREEK COUNTY

PARK COUNTY

DEER CREEK

Arapaho

National

**Forest** 

Staunton

State Park

**Seasonal and Special Vehicle Designations** 

ads Open to All Vehicles, wi

Seasonal Designation

Roads Open to All Vehicles

oads Open Only to Vehicle

50" or Less in Width

oads Open to Highway Lega

oads Open Only to Vehicle

50" or Less in Width

Legend

The designations shown on this map will remain in effect until revised with the publication of a new map. In January of each year, this motor vehicle travel map will either be revised with the publication of a new map, or it will be validated for the new year by the Ranger District with a red stamp that says: "Valid for Year 20\_\_\_"

### Parking/Dispersed Camping On The Pike National Forest

 Where designated parking areas are not available, and where not specifically prohibited, unsafe, or causing resource damage, parking on National Forest System lands within one vehicle length off of designated routes is authorized.

• Dispersed camping is authorized on National Forest System lands except in specially designated areas that are closed to camping.

 Motorized dispersed camping is authorized within one vehicle length off designated National Forest System routes, where not specifically prohibited, unsafe, or causing resource damage.

• Check with the local National Forest District office for current information on areas closed to camping and for other travel management information.

### Temporary Closures

Check with www.fs.usda.gov/psicc, Alerts and Notices tab, for current temporary closures and

• See Forest Order PSICC-2017-11 for camping and/or parking restrictions on and within 1/4 mile of National Forest System roads in the South Platte Ranger District. This Order only allows camping and/or parking in the Restricted Area where posted with these symbols:

## **Campground Information**

Most South Platte Ranger District developed recreations sites and access roads are closed

during the winter months. • Visit www.fs.usda.gov/goto/psicc/sopl, and then click on the Recreation tab, then on the camping & cabins tab, for detailed information on each campground, including the estimated opening

## **MVTM Disclaimer**

Disclaimer: GIS data and product accuracy may vary. The Forest Service reserves the right to correct, update, modify, or replace GIS products without notification. For more information, contact the Pike and San Isabel NF. Cimarron & Comanche NG. Pueblo, CO. (719) 553-1400.

Route Number	Route Designation	Length in	Length in Miles
108.B	Roads Open to Highway Legal	Feet 475	0.09
109.B	Vehicles, Yearlong Roads Open to Highway Legal Vehicles, Yearlong	528	0.10
119.A	Roads Open to All Vehicles, Yearlong	528	0.10
120.2A	Roads Open to All Vehicles, Yearlong	528	0.10
211.0	Roads Open to Highway Legal Vehicles, Yearlong	422	0.08
300.M	Roads Open to Highway Legal Vehicles, Yearlong	264	0.05
300.PA	Special Designation, Seasonal	143	0.03
300.S	Special Designation, Seasonal	528	0.10
300.U	Special Designation, Seasonal	317	0.06
360.B	Roads Open to All Vehicles, Yearlong	528	0.10
528.B	Roads Open to All Vehicles, Yearlong	528	0.10
533.B	Roads Open to Highway Legal Vehicles, Yearlong	528	0.10
533.C	Roads Open to Highway Legal Vehicles, Yearlong	528	0.10
533.D	Roads Open to Highway Legal Vehicles, Yearlong	528	0.10
533.E	Roads Open to Highway Legal Vehicles, Yearlong	264	0.05
533.F	Roads Open to Highway Legal Vehicles, Yearlong	264	0.05
533.G	Roads Open to Highway Legal Vehicles, Yearlong	528	0.10
533.1	Roads Open to Highway Legal Vehicles, Yearlong	264	0.05
533.J	Roads Open to Highway Legal Vehicles, Yearlong	528	0.10
849.1A	Roads Open to All Vehicles, Yearlong	158	0.03

Beginning Ending Mile

Post

Length

Mile Post

**Entire** 

July 1 - March 31

December 1 - April 1

December 1 - April 1



FS-873-0212