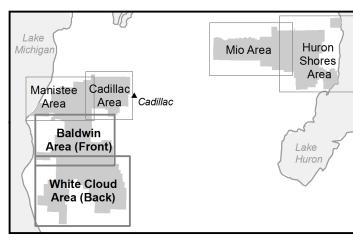


White Cloud Area (Back) Baldwin Area (Front)

National Forests Huron-Manistee Use Map

INDEX MAP

Motor Vehicle



INFORMATION SOURCES

https://www.fs.usda.gov/hmnf



Huron-Manistee National Forests Supervisor's Office 1755 South Mitchell Street Cadillac, MI 49601 (231) 775-2421 TTY: 711

Baldwin-White Cloud Ranger District 650 North Michigan Avenue P.O. Box Drawer D Baldwin, MI 49304 (231) 745-4631 TTY: 711

In the event of emergency call 911

USDA is an equal opportunity provider, employer, and lender.

VICINITY MAP





PURPOSE AND CONTENTS OF THIS MAP

The designations shown on this motor vehicle use map (MVUM) were made by the responsible official pursuant to 36 CFR 212.51; are effective as of the date on the front cover of this MVUM; and will remain in effect until superceded by the

> James Simino, Forest Supervisor **Huron-Manistee National Forests**

It is the responsibility of the user to acquire the current MVUM.This MVUM shows the National Forest System roads. National Forest System trails, and the areas on lational Forest System lands in the Huron-Manistee lational Forests that are designated for motor vehicle use pursuant to 36 CFR 212.51. This MVUM also identifies the vehicles classes allowed on each route and in each area and any seasonal restrictions that apply on those routes and in

Designation of a road, trail, or area for motor vehicle use by particular class of vehicle under 36 CFR 212.51 should not be interpreted as encouraging or inviting use, or to imply that the road, trail, or area is passable, actively maintained, or safe for travel. Motor vehicle designations include parking along designated routes and at facilities associated with designated routes when it is safe to do so and when not causing damage to National Forest System resources. Seasonal weather conditions and natural events may render designated roads and trails impassable for extended periods. Designated areas may contain dangerous or impassable terrain. Many designated roads and trails may be passable only by highclearance vehicles or four-wheel drive vehicles. Maintenance of designated roads and trails will depend on available resources, and many may receive little maintenance.

This motor vehicle use map identifies those roads, trails, and areas designated for the motor vehicle use under 36 CFR 212.51 for the purpose of enforcing the prohibition at 36 CFR 261.13. This is a limited purpose. The other public roads are shown for information and navigation purposes only and are not subject to designation under the Forest Service travel management regulation.

These designations apply only to National Forest System roads, National Forest System trails, and areas on National Forest System lands.

PROHIBITIONS

on National Forest System lands on the Huron-Manistee lational Forests other than in accordance with these

Violators of 36 CFR 261.13 are subject to a fine of up to \$5,000 or imprisonment for up to 6 months or both (18 U.S.C. 3571(e)). This prohibition applies regardless of the presence or absence of signs.

This map does not display nonmotorized uses, over-snow vehicle uses, or other facilities and attractions on the Huron-Manistee National Forests. Obtain forest visitor information from the local national forest office.

Designated roads, trails, and areas may also be subject to temporary, emergency closures. As a visitor, you must comply with signs notifying you of such restrictions. A national forest may issue an order to close a road, trail, or area on a temporary basis to protect the life, health or safety of forest visitors or the natural or cultural resources in these areas. Such a temporary and/or emergency closures are consistent with the Travel Management Rule (36 CFR 212.52 (b); 36

The designation "road or trail open to all motor vehicles" does not supersede State traffic law.

OPERATOR RESPONSIBILITIES

Operating a motor vehicle on National Forest System roads, National Forest System trails, and in areas on National Forest System lands carries a greater responsibility than operating that vehicle in a city or other developed setting. Not only must you know and follow all applicable traffic laws, you need to show concern for the environment as well as other forest users. The misuse of motor vehicles can lead to the temporary or permanent closure of any designated road, trail, or area. As a motor vehicle operator, you are subject to State traffic law, including State requirements for licensing, registration, and operation of the vehicle in question.

Motor vehicle use, especially off-highway vehicle use, involves inherent risks that may cause property damage, serious injury, and possibly death to participants. Drive cautiously and anticipate rough surfaces and features, such as 43°45'0"N snow, mud, vegetation, and water crossings common to remote driving conditions. By your participation, you voluntarily assume full responsibility for these damages, risks, and dangers. Take care at all times to protect yourself and those under your responsibility.

Much of the Huron-Manistee National Forests is remote, and medical assistance may not be readily available. Cellular telephones do not work in many areas of the Huron-Manistee National Forests. Take adequate food, water, first aid supplies, and other equipment appropriate for the conditions and expected weather.

ALWAYS REMEMBER TO RESPECT PRIVATE LAND! PROTECT YOUR PRIVILEGE. STAY ON DESIGNATED ROADS AND TRAILS AND IN DESIGNATED AREAS.

Read and understand this map in its entirety. If you have questions please contact the Huron-Manistee National Forests for clarification.

As a motor vehicle operator on a National Forest System road, trail, or area, you must comply with this map, as well as all Federal, State, and local laws and regulations.

Motor vehicle designations include parking along designated routes and at facilities associated with designated routes when it is safe to do so and when not causing damage to National Forest System resources.

> Motorized dispersed camping off designated routes is prohibited.

The Forest Service manages e-bikes as a motor vehicle. Class 1, 2, and 3 e-bikes are allowed on roads designated for all classes of motor vehicles and roads designated for motorized mixed use. Class 1, 2, and 3 e-bikes are also allowed on trails open to all classes of motor vehicles, including motorcycles; and trails designated

for those classes of e-bikes.

Roads Open to Highway Legal Vehicles **---** Trails Open to Vehicles 50" or Less in Width · · · · Trails Open to Motorcyles Only

Special Designation (See Table) asonal Designation (See Table)

hways, US, State, County Other Public Roads 9999 Short Route Identifier Motorized Trailhead (recreation site locations are approximate,

▲ FS Campgrounds not all sites 2 Information Site Other Rec Site Town

Forest Boundary National Forest System Lands Non-National Forest System Lands within the National Forest

Lakes and Rivers

This symbol indicates the road or trail is open to classes of vehicles other than those listed above. Refer to the Seasonal and Special Designation Table for further instructions.

Other Public Roads and Trails:

Highways, U.S., State

Other Public Roads

Other Public Trails

cities outside the forest boundary.

Short Route Identifier:

This symbol, used in conjunction with one of the other These roads are open to all motor vehicles, including road or trail symbols, indicates that the road or trail is smaller off-highway vehicles that may not be licensed for open only during certain portions of the year. Refer to highway use (but not to oversize or overweight vehicles Seasonal and Special Designation Table for further

Roads Open to Highway Legal Vehicles Only:

These roads are open only to motor vehicles licensed under State law for general operation on all public roads within the

Trails Open to Vehicles 50 Inches or Less in Width: These trails are open only to motor vehicles less than 50 inches in width at the widest point on the vehicle.

These trails are open only to motorcycles. Sidecars are not

Motorized Trail Access This symbol indicates a trailhead for access to a motorized route. Not all motorized routes have trailheads and those

5105, 5198, 5198-B, 5198-C, 5198-D, 6061, 6106, 6144, 6267, 6341, 6540, 6601, 6610, 6649, 6719, 6722, 6723, 0-0.1 mi 9914, 9921, 9927-A, 9927-B, 9948, 9952-A 5146, 5198-A, 5260, 5278, 5550, 5567, 6091, 6093, 6098, 6104, 6107, 6108, 6114, 6133, 6155, 6233, 6310, 6311, 6312, 6350, 6369, 6423, 6501, 6508, 6510, 6543, 6549, Roads Open to All Vehicles, 6550, 6566, 6595, 6608, 6609, 6630, 6652, 6660, 6666, 6672, 6700, 6701, 6702, 6717, 6721, 6721-A, 7993, 8388, 8417, 8558, 8877, 8964, 8966, 8996, 9080, 9818, 9838 5064, 5076, 5135, 6012, 6069, 6071, 6094, 6105, 6121, 6165, 6168, 6169, 6196, 6229, 6241, 6294, 6313, 6347, 0.2-0.3 mi 6363, 6372, 6421, 6478, 6526, 6564, 6572, 6582, 6591, 6622, 6696, 7971, 7986, 9829, 9889, 9901 Roads Open to All Vehicles 0-0.1 mi Seasonal (see other table) 8549, 9912, 9916 0.1-0.2 mi ----5249-A, 9923-A, 9923-B 0-0.1 mi Roads Open to Highway Legal 0.1-0.2 mi 5163, 6087, 6115, 7987 Vehicles, Yearlong 6386, 6470, 6671, 7979 0.2-0.3 mi Roads Open to Highway Legal

9923-C

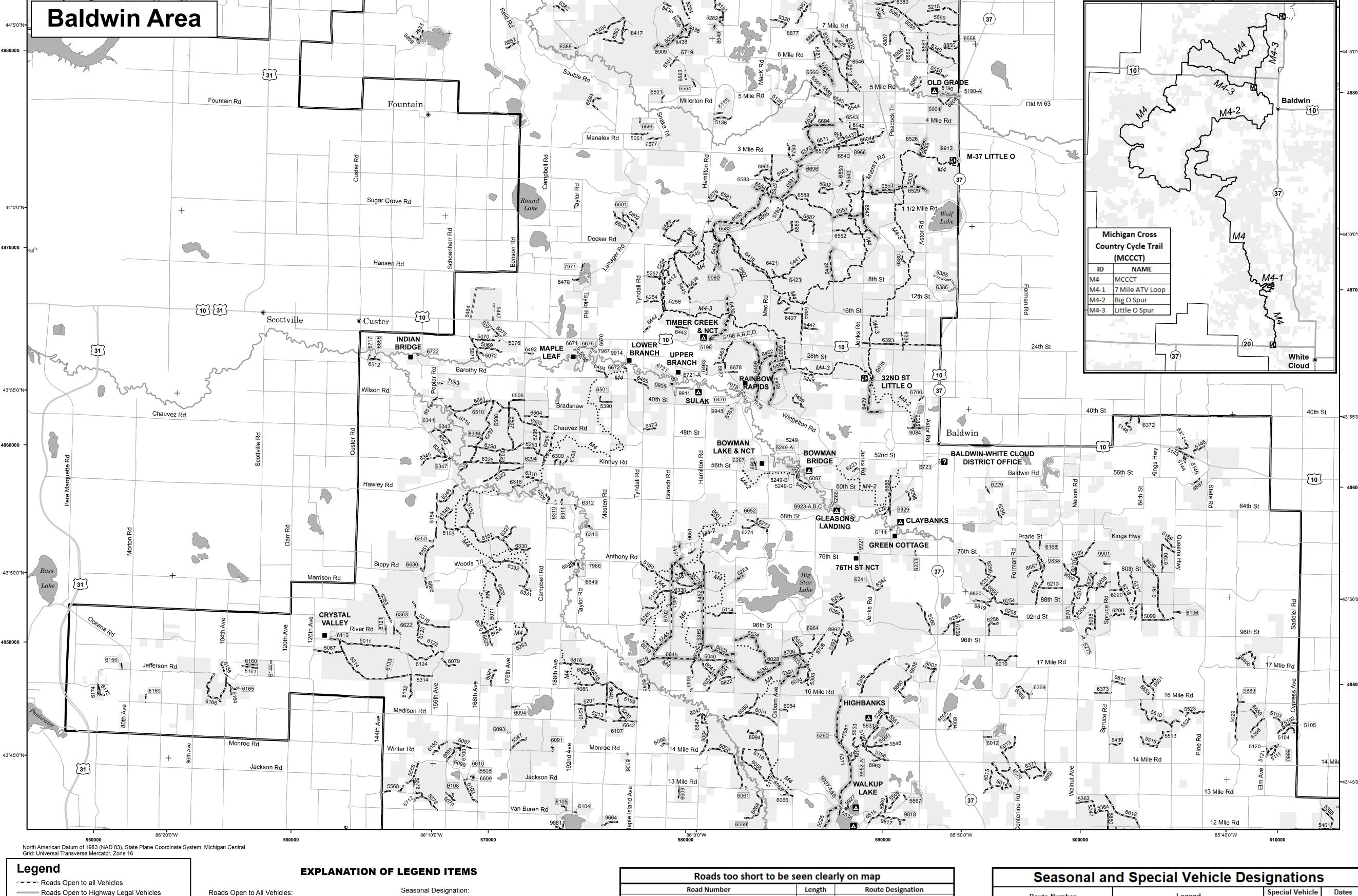
5190-A

0-0.1 mi


0.1-0.2 mi

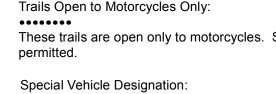
Vehicles, Seasonal (see other table)

Seasonal and Special Vehicle Designations **Route Number** Designation 5024, 5198, 5311, 5393, 5442, 5451, Roads open to all Vehicles, All Highway Legal | 01/01-12/3 5452, 5485, 5525, 5782, 6023, 6024, with Seasonal Designation 6028, 6033, 6036, 6040, 6041, 6276, 6283, 6409, 6418, 6430, 6458, 6459, 04/01-11/30 All Non-Highway 6462, 6529, 6535, 6547, 6551, 6553, 6567, 6570, 6583, 6584, 6645, 6646, Legal Vehicles and e-bikes 6680, 6691, 6694, 6706, 6808, 8436, 8549, 8909, 9084, 9085 04/26-09/23 5190, 5190-A Roads open to highway legal Seasonal vehicles only, with Seasonal Designation 5249-B, 5249-C 05/10-10/07 Roads open to highway legal Seasonal ehicles only, with Seasonal Designation esignation 05/03-09/2 5631 Roads open to all Vehicles, with Seasonal Designation esignation 09/01-12/01 Roads open to all Vehicles, with Seasonal Designation Designation 04/01-12/01 9912, 9916 Roads open to all Vehicles, easonal with Seasonal Designation Designation 9923-C Roads open to highway legal Seasonal 04/15,09/01vehicles only, with Seasonal Designation 10/15



	- 1
1	Sea
	 Inte
	 – High
	 – Oth





This symbol is used for roads that are too short to show a symbol type on the map. The symbol contains the road or trail number. Users should refer to the corresponding number in the Short Route Table for more information on the designated route.

that do may range from primitive to developed.

These symbols are used to show routes that the Forest

Service does have not jurisdiction over and has not

designated for motorized use. These symbols are part of

the reference layers showing connections to towns and

FS-873-0904