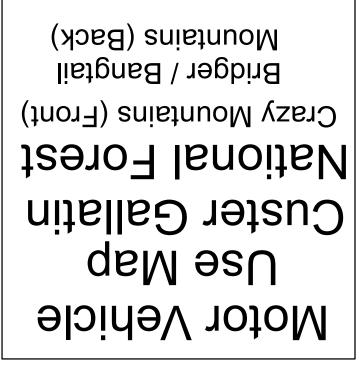
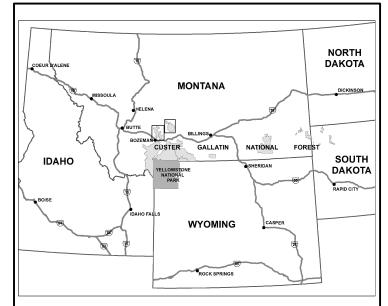
9 nu flu oi ng A	ļΟ	t u e	emtre	d ə Q	sətst2	bətinU
Service				1SƏ.	10-l	





VICINITY MAP



INFORMATION SOURCES

CUSTER GALLATIN NATIONAL FOREST SUPERVISOR'S OFFICE P.O. Box 130, 10 E. Babcock Street Bozeman, MT 59771 Phone: (406) 587-6701 (406) 587-6801 (Telephone Device for the Deaf-TDD) Website: www.fs.usda.gov/custergallatin

> **BOZEMAN RANGER DISTRICT** 3710 Fallon Street, Suite C Bozeman, MT 59718 Phone: (406) 522-2520 (Voice & TDD)

YELLOWSTONE RANGER DISTRICT 5242 Highway 89 South Livingston, MT 59047 Phone: (406) 222-1892 (Voice & TDD)

GARDINER RANGER DISTRICT P.O. Box 5, Highway 89 South Gardiner, MT 59030

Phone: (406) 848-7375 (Voice & TDD) HEBGEN LAKE RANGER DISTRICT

P.O. Box 520, 331 Highway 191 North West Yellowstone, MT 59758 Phone: (406) 823-6961 (Voice & TDD)

WEBSITE

This map and other Custer Gallatin National Forest Motor Vehicle Use Maps are available for download at this website:

www.fs.usda.gov/main/custergallatin/maps-pubs



PURPOSE AND CONTENTS OF THIS MAP

The designations shown on this motor vehicle use map (MVUM) were made by the responsible official pursuant to 36 CFR 212.51; are effective as of the date on the front cover of this MVUM; and will remain in effect until superceded by the next MVUM.

C Erilon

Forest Supervisor, Custer Gallatin National Forest It is the responsibility of the user to acquire the current MVUM. This MVUM shows the National Forest System roads, trails and areas on National Forest System lands in the Yellowstone and Bozeman Ranger Districts that are designated for motor vehicle use pursuant to 36 CFR 212.51. This MVUM also identifies the vehicle classes allowed on each route and in each area; and any seasonal restrictions that apply on those routes and in those areas.

Designation of a road, trail, or area for motor vehicle use by a particular class of vehicle under 36 CFR 212.51 should not be interpreted as encouraging or inviting use, or implying that the road, trail, or area is passable, actively maintained, or safe for travel. Motor vehicle designations include parking along designated routes and at facilities associated with designated routes when it is safe to do so and when not causing damage to National Forest System resources. Seasonal weather conditions and natural events may render designated roads and trails impassable for extended periods. Designated areas may contain dangerous or impassable terrain. Many designated roads and trails may be passable only by high-clearance vehicles or four-wheel drive vehicles Maintenance of designated roads and trails will depend on available resources, and many may receive little

This motor vehicle use map identifies those roads, trails, and areas designated for the motor vehicle use under 36 CFR 212.51 for the purpose of enforcing the prohibition at 36 CFR 261.13. This is a limited purpose. The other public roads are shown for information and navigation purposes only and are not subject to designation under the Forest Service travel management regulation.

These designations apply only to National Forest System roads, National Forest System trails, and areas on National Forest System lands.

PROHIBITIONS

It is prohibited to possess or operate a motor vehicle on National Forest System lands on the **CUSTER GALLATIN NATIONAL FOREST other than in** accordance with these designations (36 CFR 261.13).

Violations of 36 CFR 261.13 are subject to a fine of up to \$5,000 or imprisonment for up to 6 months or both (18 U.S.C. 3571(e)). This prohibition applies regardless of the presence or absence of signs.

This map does not display nonmotorized uses, over-snow uses, or other facilities and attractions on the CUSTER GALLATIN NATIONAL FOREST. Obtain forest visitor information from the local national forest office.

Designated roads, trails, and areas may also be subject to temporary, emergency closures. As a visitor, you must comply with signs notifying you of such restrictions. A national forest may issue an order to close a road, trail, or area on a temporary basis to protect the life, health or safety of forest visitors or the natural or cultural resources in these areas. Such a temporary and/or emergency closures are consistent with the Travel Management Rule (36 CFR 212.52 (b); 36 CFR 261 subpart B).

The designation "road or trail open to all motor vehicles" does not supersede State traffic law.

OPERATOR RESPONSIBILITIES

Operating a motor vehicle on National Forest System roads, National Forest System trails, and in areas on National Forest System lands carries a greater responsibility than operating that vehicle in a city or other developed setting. Not only must you know and follow all applicable traffic laws, you need to show concern for the environment, as well as other forest users. The misuse of motor vehicles can lead to the temporary or permanent closure of any designated road, trail, or area. As a motor vehicle operator, you are also subject to State traffic law, including State requirements for licensing, registration, and operation of the vehicle in question.

Motor vehicle use, especially off-highway vehicle use, involves inherent risks that may cause property damage, serious injury, and possibly death to participants. Drive cautiously and anticipate rough surfaces and features, such as snow, mud, vegetation, and water crossings common to remote driving conditions. By your participation, you voluntarily assume full responsibility for these damages, risks, and dangers. Take care at all times to protect yourself and those under your responsibility.

Much of the Custer Gallatin National Forest is remote. Medical assistance may not be readily available. Cellular telephones do not work in many areas of the Custer Gallatin National Forest. Take adequate food, water, first-aid supplies, and other equipment appropriate for the conditions and expected weather.

ALWAYS REMEMBER TO RESPECT PRIVATE LAND! PROTECT YOUR PRIVILEGE. STAY ON DESIGNATED ROADS AND TRAILS AND IN DESIGNATED AREAS.

Read and understand this map in its entirety. If you have questions please contact the Custer Gallatin National Forest for clarification.

As a motor vehicle operator on a National Forest System road, trail, or area, you must comply with this map, as well as all Federal, State, and local laws and regulations. Compliance with these rules is your responsibility.

Legen	d	
	Roads Open to Highway Legal Vehicles	
	Roads Open to All Vehicles	
• • • • • • • •	Trails Open to Motorcyles Only	
	Trails Open to Wheeled Vehicles 50" or Less in Width	
••••	Dispersed Camping (Use along with road and trail symbols above}	
	Seasonal Designation (See Table) (Use along with road and trail symbols above}	
	Interstate	
	Other Public Roads	
	Other Public Trails	
ED	Motorized Trailhead	4
	FS Campground	
$\overline{\Delta}$	Peaks	
	Forest or Unit Boundary	51:
	National Forest System Lands	
	Non-National Forest System Lands within the National Forest	
	Township and Range Lines	
	Section Lines	
	Lakes and Rivers N	
	\wedge	
0	1 2 3 4	

EXPLANATION OF LEGEND ITEMS

Roads Open to Highway Legal Vehicle Only:

These roads are open only to motor vehicles licensed under State law for general operation on all public roads within the State.

Roads Open to All Vehicles:

These roads are open to all motor vehicles, including smaller off highway vehicles that may not be licensed for highway use (but not to oversize or overweight vehicles under State traffic

Trails Open to Motorcycles Only:

••••• These trails are open only to motorcycles. Sidecars are not permitted.

Trails Open to Wheeled Vehicles 50 inches or Less in Width:

These trails are open only to wheeled, motor vehicles less than 50 inches in width at the widest point on the vehicle.

Seasonal Designation:

This symbol, used in conjunction with one of the other road or trail symbols, indicates that the road or trail is open only during certain portions of the year. Refer to the Seasonal and Special Designation Table for further instructions.

Dispersed Camping:

.

This symbol is used along with a designated road or trail to indicate that limited cross-country motor vehicle use is allowed within 300 feet of that route, solely for the purpose of 5100000 dispersed camping.

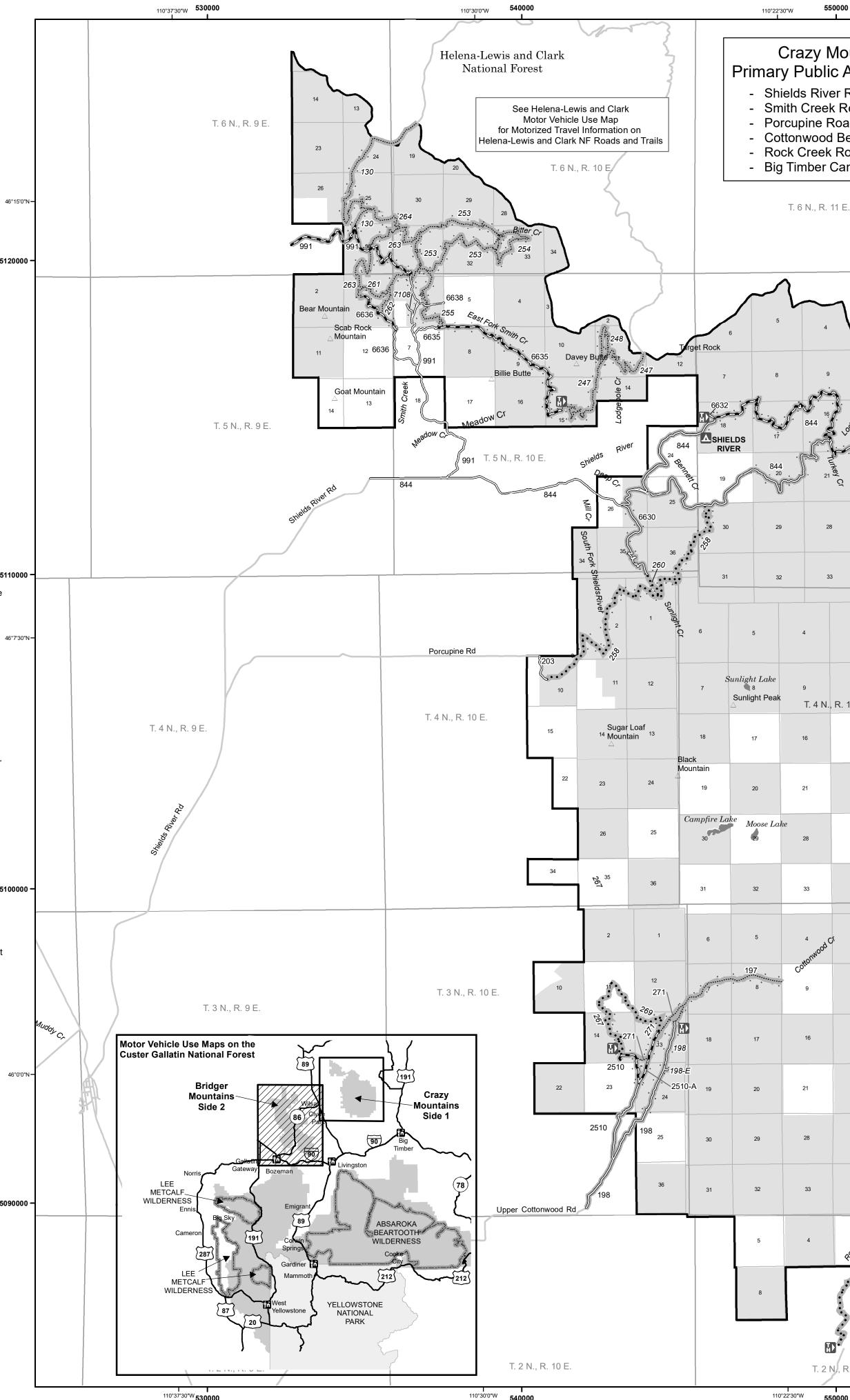
Motorized Trail Access:

T)

This symbol indicates a trail head for access to a motorized route. Not all motorized routes have trail heads and those that do may range from primitive to developed.

BLANKET STATEMENTS FOR TRAVEL MANAGEMENT.

- In areas along designated motor vehicle routes where general dispersed camping with motor vehicles is not allowed, a small number of designated dispersed campsites have been marked on-the-ground. In these designated dispersed camp sites, the access road to the site and the site itself are only open to motor vehicles during the same season of use indicated for the adjacent road or trail.
- There are numerous short designated motor vehicle routes around the forest that are sometimes too small to display. These routes are signed on the ground with route numbers. If they are too small to display on the MVUM, they are not referenced on the route table. The seasonal restriction for the short spurs are the same as its adjacent primary access route.
- On the Custer Gallatin National Forest, designated motorized TRAILS open to wheeled vehicles less than 50 inches in width, are ONLY open to OHVs and MOTORCYCLES that meet the following criteria:
- OHVs are defined as: motorized, wheeled trail vehicles that are less than 50 inches in width at the widest point on the vehicle.
- Motorcycles are defined as: motorized, wheeled trail vehicles that are less than 50 inches in width at the widest point on the vehicle, with a maximum of two wheels in-line with the direction of travel.



110°37'30"W 530000

^{110°30'0"W} 540000

110°22'30"W

00				110°15'0	"W	560000					
		Г		Desig	nated N	lotoriza					
ountains		Designated Motorized Routes (crazies) Route Number Route Name Dates Allowed Beginning Endition Endition						Ending	{		
	ss Roa	de	Route Numbe	er	Route	e Name		Dates Allowed	Mile Post	Mile Post	41
					s open to Hi	ghway Lega	I Vehicle	es only			
•	FSR 844 ⁻ SR 991)	· ·	197 107 A		mber Creek Ro			Year-round	0.000	4.000	
ad	OIX 331)		197-A 203		dmin Site Road pine Road			Year-round Year-round	0.000	0.400	
Bench R			844	Shield	ls River Road			Year-round	0.000	5.010	11
Road No		-	991		Creek Road			Year-round	0.000	5.270	
anyon F	koad		6635 6636		Fork Smith Cree Mountain Road			Year-round Year-round	0.000	0.640	
			6638		/ Goat Road			Year-round	0.000	0.620	-46°15'0"N
E.		-	7108	Billy C	Goat Road			Year-round	0.000	0.360	
		-		Roads	s open to Hi	ghway Lega	l Vehicle	es only, with S	easonal		
		-		Desig	nation						
		-	198 198-E		wood Creek Ro	oad		05/16 - 12/31	10.460 0.000	15.490 0.100	- 5120000
			844		Is River Road			06/16 - 12/01	5.010	12.173	
		-	844	Shield	Is River Road			06/16 - 12/01	17.748	21.093	
\		-	2510 6630	Ibex F	load ht Creek Road			05/16 - 12/31	0.000	1.700 2.357	
	T. 5 N., R. 11	E	6632		all Creek Road			06/16 - 12/01	0.000	0.165	
3		-									
		(s open to Al nation	Wheeled (No	on-Tracked)	, Vehicles with	n Seasonal	1	
10			844		Is River Road			06/16 - 12/01	12.173	17.748	
		\mathbf{S}	991		Creek Road			06/16 - 12/01	5.270	8.610	
odgepole Cr 15 6634	14	/	2510 2510-A	Ibex F	Road			05/16 - 12/31	1.700 0.000	2.500 0.860	41
V interest	L .	/	6634		y Creek Road			06/16 - 09/14	0.000	1.719	11
6634	1		6635		Fork Smith Cre			06/16 - 10/14	0.640	4.660	
22	23	-	6636	Goat	Mountain Road			06/16 - 12/01	1.337	2.483	{
÷	5	-		Trails	and Gated I	Roads open	to Whee	led (Non-Tracked) Vehicles	50 Inches	11
	4			or les	s in width, w	-		ation (OHVs and	Motorcycles O	inly)	
27	26		130 130		/ Run Trail / Run Trail			06/16 - 10/14 06/16 - 9/14	0.000	0.542 4.740	
			197		nwood Lake Tra	il		06/16 - 10/14	0.000	2.600	11
		-	247		Lodgepole Trail			06/16 - 10/14	0.000	4.460	
34	35	5	248 253		Lodgepole Trai Creek Trail			06/16 - 10/14 06/16 - 10/14	0.000	1.550 6.230	- 5110000
			254		Bitter Creek Tr	ail		06/16 - 10/14	0.000	2.010	H
		-	255		Smith Connect			06/16 - 10/14	0.000	1.900	
3	2	1 '-	261 262		Scab Rock Tra Scab Rock Tra			06/16 - 10/14 06/16 - 10/14	0.000	1.687 0.626	—46°7'30"N
		-	263	Bitter	Honey Trail			06/16 - 10/14	0.000	3.515	11
			264		Smith Connect	tor Trail		06/16 - 10/14	0.000	1.070	{
10	11	12 -	271	lbex T	rall			06/16 - 10/14	0.000	1.527	11
. 11 E.				··· Traile	open to Mo	torcycles wi	ith Seas	onal Designati	on	1	11
		-	258		-	, 0, 0, 0, W		06/16 - 09/14	0.000	4.860	{
15 14 13 -		258		Shields Lowline Trail Sunlight Ridge Trail Porcupine Ibex Trail			06/16 - 09/14 06/16 - 09/14	0.000	4.860 0.500	11	
		267	Porcu				06/16 - 09/14	13.844	16.236	11	
		-	269 270		Creek Tie Trail Creek North Tra			06/16 - 09/14 06/16 - 10/14	0.000	2.073 8.186	{
22	23	24	210	ROCK				00/10 - 10/14	0.000	0.100	1
	Cave La	ke									
	1		30	29	28	27	26				
27	26	25						B	lack Butte		
	Conical Peal	k									
24			31	32	33	34	35	5 36			ELODOOC
34 Glac		36 Twin Lakes									- 5100000
Cottonu		Lates	В	ig Timber Cr		197					
Lake 3 ●	2		Peak ₆ Granite Lake	5	4	1	2	197 1			
	Druckmill La	lon	Granite Lake Lake Blue Lake	2	HALF MOON		2				
		Pear Lak		Big Tim Peak				197-A	Can	Timber	
10	Rock Lake	12	7	8	9	10	11	12	Canyor	' Rd	
•			Craz	zy Peak							
	ld	ldings Peak	Crazy Lake								
15	14	13	18	17	16 T. 3 N.,	15 R. 12 E.	14	13			
15		Sme	eller Lake		1. 0 11.,						—46°0'0"N
•••••											40 0°0°N
22	23	24	19	20	21	22	23	24			
270											
8		, R. 11 E.							Raspberr	rv	
27.	26	25	30	29	28	27	26	25	Butte	J	
27											
: : :		20	Swamp		22	24	25				
34	35	36	31	32	33	34	35				5000000
				/iew Peak							5090000
* 3			6	F	4	3	1				
Ct 3 .	2	1	6	5	4	3					
۴							1				
	44	12	7	8	9	10					
•	11	12		o		Kid Reyal					
	L					Mountain					
/								f 1983 (NAD 83) rcator, Zone 12N			
R. 11 E.					T. 2 N	., R. 12 E.		, _0.10 1211			
					1				1		